

Greater Downtown Tuscaloosa Historic Resources



Contents

Summary	1
Historic Resource Survey Methodology	2
General Information	
Previous Documentation	3
Historic Resources Within the Study Area	3
National Register of Historic Places	4
Local Historic Designation	
Other Documentation	
Planning Sub-Areas 6	
Riverfront	
Downtown Core	8
Queen City	13
Greensboro/Bryant Drive	
South 22nd Avenue	
Lurleen Wallace	16
Capital Park	17
MLK	19
Stillman	20
Historic Preservation Resources.	22
Historic Preservation Tools	23
National Register of Historic Places	23
Local Historic Districts	
Planning & Zoning Tools	
Easements	26
Revolving Funds	26
Main Street Program / Façade Grant Program	27
Justification for Use of Historic Preservation as an Economic Revitalization Tool	27
Federal Tax Incentives	27
Tourism	28
Stabilization/Enhancement of Property Values	28
Recommendations	29
Modifications to the Downtown Tuscaloosa Historic District	29
Possible Residential Historic Districts	
Potential Individually National Register Eligible Resources	32
Conservation Areas/Scattered Resources	

Appendix A: Historic Designations	34
Appendix B: Properties Surveyed (Outside Downtown)	
Appendix C: Properties Surveyed (Downtown)4	
Appendix D: Properties Included in Downtown NR District and/or	
PELA Survey That Have Been Demolished4	14

Historic Resources

November 27, 2007 (Revised March 31, 2009)



Summary

Historic preservation is increasingly being recognized as an essential component of economic development. Studies indicate that the rehabilitation of existing buildings stimulates a greater economic return per dollar spent than do highway construction, new construction, and the expansion of industry. Historic preservation has additional economic benefits in terms of tourism, the enhancement of property values, and the promotion of community sustainability. The importance of historic preservation to community revitalization has been demonstrated in thousands of towns all across America and the lessons they provide are relevant to the Greater Downtown Tuscaloosa study area.

Donovan Rypkema, a nationally-recognized expert on the economic benefits of historic preservation, has noted that he "cannot identify a single example of a sustained success story in downtown revitalization where historic preservation wasn't a key component of that strategy. Not one. Conversely the examples of very expensive failures in downtown revitalization have nearly all had the destruction of historic buildings as a major element."

Despite a considerable amount of modern infill development, the Greater Downtown Tuscaloosa study area retains a wealth of historic resources. The area's historic buildings help to define its sense of place, scale, and overall character. Many of these buildings have been rehabilitated in recent years and continue to contribute to the city's economic vitality. With proper planning and incentives, the condition of many additional historic buildings can also be significantly improved.

A large number of these buildings are listed in the National Register of Historic Places as part of either the Downtown Tuscaloosa Historic District or the Druid City Historic District. There are also several individuallylisted properties in the area. Historic resource survey work completed as part of this project indicates that the Downtown Tuscaloosa Historic District can and should be revised and that an additional residential area and several additional scattered historic resources may be eligible for the National Register.

Historic buildings in the Greater Downtown area are generally grouped into three areas: the central downtown commercial district, a large residential area west of Lurleen B. Wallace Boulevard, and a smaller residential district west of Queen City Avenue. The survey completed for this project evaluated 563 properties, including all buildings within the core downtown commercial area. The recorded buildings span a wide period of construction and a diversity of architectural styles.

Historic Resource Survey Methodology

Literature & Records Review

Background historical research was available through the National Register nomination for the Downtown Tuscaloosa Historic District and the 2004 survey completed by FuturePast for P. E. LaMoreaux & Associates (PELA). Additional research was completed for this project, primarily to document the historical development of the community in the mid-20th century. Appropriate archival sources were reviewed as were the collections of the Alabama Historical Commission, the National Register of Historic Places and HABS/HAER. The results of the research was included on the individual field survey forms. In addition, as part of a separate project Schneider Historic Preservation, LLC completed H.A.B.S. level documentation for a portion of the downtown area to be affected by the a downtown urban renewal project.

Field Inventory

Fieldwork for this project was completed by Schneider Historic Preservation, LLC between March and June 2006. An intensive historic sites inventory was conducted within the project area to record resources that were eligible for survey but not included in the 2004 study. In addition, survey forms were prepared for sites located in the Downtown Tuscaloosa Historic District that were excluded from the 2004 study. Sites recorded in the 2004 survey were also revisited and information was updated to reflect changes that had occurred since the completion of that project.

The survey was conducted in accordance with the requirements of the Alabama Historical Commission and the Secretary of the Interior's Standards for identification. All above-ground buildings, structures, and objects that were constructed prior to 1956 were recorded. For each site inventoried, a unique inventory number was be assigned, a survey form was completed, a digital photograph or photographs was taken, and the site was indicated on an appropriate base map.

All field survey work was entered into a FileMaker Pro computer database. Information from the 2004 survey report was also digitized and added to the database, although this information is limited to geographic information and notations of changes in condition.

Report

This report summarizes the project's methodology, geographic coverage and survey results. The report describes the historic resources and related landscape features identified and assesses the potential eligibility of any or all of the identified resources for the National Register of Historic Places. A "fair and reasonable" approach was taken to determine the eligibility of resources for the National Register and all resources were evaluated utilizing appropriate National Register Bulletins.

Products

Survey Report - This document.

Database - A computer database was prepared utilizing Filemaker Pro software. The survey was provided as both a database and as Adobe portable document format (pdf) files.

Maps One survey map was prepared: *Greater Downtown Study, Tuscaloosa, Alabama: Historic Resources Map*

Photographs - Digital photographs were taken of each site and were provided on computer compact disks.

General Information

Surveyor Schneider Historic Preservation, LLC 411 East 6th Street Anniston Alabama 36201 www.shphistoric.com

Field Survey, Architectural Evaluation: David B. Schneider

Dates: March 1 – June 30, 2006

Geographic Area: Greater Downtown Study Area, Tuscaloosa, Alabama

Sites Surveyed: 568

110 resources had been identified in a 2004 historic sites survey conducted by FuturePast. These sites were revisited as part of this project, survey information was updated and new digital photographs were taken. An additional 44 resources were identified in the Downtown Tuscaloosa Historic District that are outside the survey area of the FuturePast study. Each building was incorporated into the survey database along with a current photograph. Site numbers on individual survey forms correspond to the survey map.

Previous Documentation

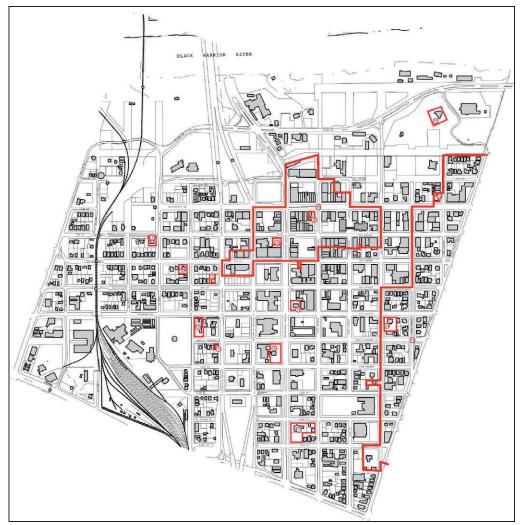
- Commercial District The Downtown Tuscaloosa Historic District was listed in the National Register in 1986 and was expanded in 1989 and 1997. The nomination form contains a brief historical narrative and description of the district as well as an inventory of contributing and noncontributing resources. New survey forms and digital photographs for each resource were prepared during this project.
- 2004 Survey A historic resource survey of the Tuscaloosa Downtown Urban Redevelopment area was conducted in 2004 by FuturePast for PELA. 110 resources were recorded in a narrative format. Survey numbers for each project were cross-referenced and both numbering sets were indicated on survey forms,
- National Register Nomination forms are on file with the Alabama Historical Commission for sites listed in the National Register of Historic Places.
- Alabama Register Nomination forms are on file with the Alabama Historical Commission for sites listed in the Alabama Register of Landmarks and Heritage.
- HABS Seventeen resources were recorded by the Historic American Buildings Survey (HABS) within the study area. The documentation is available from the Library or Congress and can be viewed via the internet through their American Memory collection. (see Appendix A). In addition, Schneider Historic Preservation, LLC completed similar documentation for all buildings located on Blocks #5 and #6 of the study area plus two buildings on Block #2. This information was filed with the Alabama Historical Commission in 2007.

Historic Resources Within the Study Area

Historic resources within the Greater Downtown are typically designated through listing in the National Register of Historic Places or by local designation through the City of Tuscaloosa's Historic Preservation Commission. More detailed information about these programs is provided later in the report.

National Register of Historic Places

The National Register of Historic Places is a listing administered by the U. S. Department of the Interior, National Park Service. Its purpose is to recognize and promote places that are important in American history, architecture, and/or culture. National Register listings typically take two forms: 1) listings of individual properties; or 2) listings of districts encompassing a grouping of contiguous properties. In districts, resources are designated as either being contributing or noncontributing. Noncontributing resources are typically buildings that are not representative of the historic characteristics of the district, that have been significantly altered, or that were constructed outside the district's period of significance. The National Register is essentially an honorary designation, typically placing no restrictions on property owners. However, federally licensed or funded undertakings are required to take into consideration the impact of those undertakings on resources that have been listed in, or determined to be eligible for listing in, the National Register.

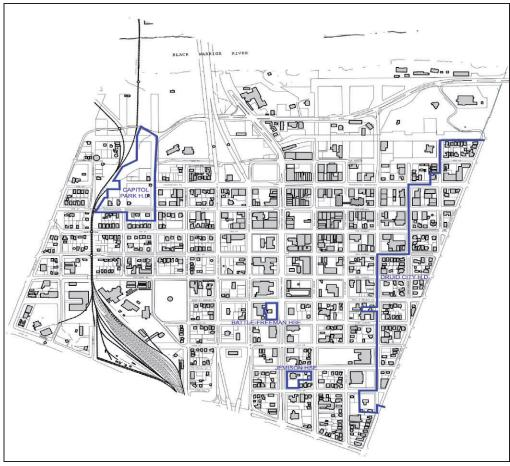


National Register Listings in the Study Area

 Old Tuscaloosa County Jail; 2. Wheeler Hse; 3. Searcy House; 4. First African Baptist Church
 Murphy-Collins House; 6. Battle-Freeman House; 7. Jemison House; 8. Bama Theatre; 9. City National Bank 10 Downtown Tuscaloosa H.D.; 11. Queen City Pool and Pool House; 12. Guild-Verner House 13. Collier-Overby House; 14. Searcy House; 15. Druid City H.D.

Local Historic Designation

The City of Tuscaloosa, through its Historic Preservation Commission, officially designates local historic districts and has established a design review process to help insure the preservation of the character of these districts. Within each historic district, all projects that result in exterior changes to buildings or their settings are required to obtain a "certificate of appropriateness" from the Tuscaloosa Historic Preservation Commission before a building permit may be issued. The Commission is a city board consisting of nine members nominated by the mayor and appointed by the city council.



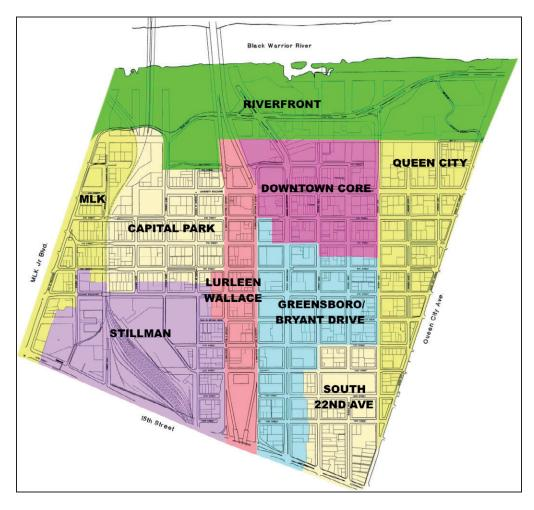
Local Historic Designations in the Study Area 1. Capital Park H.D.; 2) Druid City H.D.; 3. Battle-Freeman House; 4. Jemison House

Other Documentation

In addition to the National Register and local designation, there are a number of additional sites that have been recorded in the Greater Downtown Area by listing in the Alabama Register of Landmarks and Heritage and the Historic American Buildings Survey (HABS). The Alabama Register is an honorary designation that is patterned after the National Register, but that recognizes resources that are significant to the state. HABS is a program of the National Park Service that documents significant historic buildings through written narratives, architectural drawings, and photographs.

Schneider Historic Preservation, LLC recently completed for the City of Tuscaloosa HABS documentation for all of the buildings on the blocks bounded by 6th and 7th Streets and 21st and 23rd Avenue and at the northwest corner of 7th Street and 21st Avenue that are proposed for demolition as part of the Federal Courthouse project. In addition to narrative histories of the buildings and large format photography, streetscape elevation drawings were prepared for each block. A summary report also includes information about historic African-American businesses in the downtown area.

Planning Sub-Areas



Riverfront

Despite the importance of the river to Tuscaloosa's history, only two resources were eligible for survey within this planning sub-area. The Queen City Bathhouse on Queen City Avenue is individually listed in the National Register. The Gulf, Mobile & Ohio Railroad Bridge and its associated trestles were recorded by the Historic American Buildings Survey and are eligible for listing in the National Register.

Although the area has seen successive eras of redevelopment, the nature of known historical development along the riverfront suggests that there is a likelihood that significant archaeological resources remain.



Perspective Map of Tuskaloosa, Ala., 1887



Queen City Bathhouse (Left), Gulf, Mobile & Ohio Railroad Bridge (Right)

Downtown Core

The downtown core is Tuscaloosa's traditional central business district and it has a dense concentration of historic resources, particularly in the blocks along University Boulevard between Lurleen B. Wallace Boulevard South and 21st Avenue and Sixth Street between Lurleen Wallace and 24th Street. This area retains a rich and varied collection of predominantly late-19th to early-20th century buildings representing a wide variety of historic architectural styles. Together with the two blocks roughly bounded by 21st and 23rd Avenue and 6th and 7th Streets, these areas formed the core of the Downtown Tuscaloosa National Register Historic District.

The Downtown Historic District was recognized through listing in the National Register both for its historical significance as the city's primary historic commercial area and its architectural character. Many of the buildings within the district are excellent examples of period commercial architecture and the overall grouping of these buildings gives the Downtown Core its unique and recognizable historic character.









Commercial Properties Between University Boulevard and 7th Street, From Top, Left to Right: Kress Building (1939), 2223 University Blvd.; Bama Theatre (1938), 600 Greensboro Ave.; First National Bank (1925); 2330 University Blvd.; Louisville & Nashville Railroad Station (1912), 301 Greensboro Ave; Allen & Jemison Hardware Store (1903), 620 Greensboro Ave.; Commercial Building (ca. 1910), 516 Greensboro Ave.; Alston Building (1909), 2400 6th St.



Existing Downtown Historic District Key: Dark Gray = Contributing; Light Gray = Noncontributing; X = Gone

The planned demolition of the buildings along the south side of 6th Street between 21st and 23rd Avenue will considerably alter nature of the district. In addition to the loss of these buildings, the demolitions will also remove a series of buildings along the southern halves of the blocks that would have been eligible for an expansion of the district's boundaries and will isolate a block of additional buildings to the south that might also have been eligible for such an expansion. As a result, it is recommended that the National Register nomination for the district be updated and its boundaries adjusted to remove the blocks where demolition will occur and to expand the district to include additional areas that now appear to be eligible. Additional documentation is also recommended to determine if resources #369, 371, 372, 381, and 383 should be included in such an expansion.

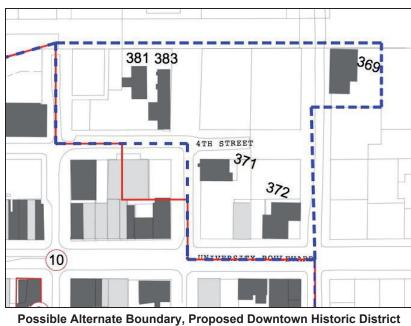


Some of the Buildings to be Demolished as Part of the Federal Courthouse Project Alta Apartments (1900/1939), 2127-2129 6th St.; 6th Street streetscape; Austin Motor Co. (circa 1910), 2201-2209 6th St.; Diamond Theatre (1946), 634 23rd Ave.



Proposed Downtown Historic District

Key: Dark Gray = Contributing; Light Gray = Noncontributing; Red Line = Existing Boundary; Blue Dash = Proposed Boundary



Additional documentary research recommended to date buildings and establish significance.

The proposed demolitions for the courthouse project will physically isolate a small concentration of buildings along the southwest side of 23rd Street between 7th and 8th Avenues and along 7th Street that would otherwise have been eligible for inclusion in the expanded Downtown historic district. Several of the buildings along 7th Street were traditionally the home of African-American businesses and, together with the Diamond Theatre and other buildings to be removed, formed the core of a small historic mid-20th century African-American commercial area. The surviving buildings should be documented and may remain eligible for the Alabama Register.



Remnants of a Mid-20th Century African-American Commercial District Dr. Andrew D. McKenzie/Dr. Marshall P. Gilmer Office (circa 1945), 2234 8th St.; building at right is listed in the 1950 city directory as Cain' Billiard Parlor

Queen City

The Druid City Historic District (National Register, local) covers most of the Queen City Planning Sub-area. This district is typified by a diverse collection of mid-19th to early 20th century residences of a variety of architectural styles and differing scale. Common housing types include bungalows, Tudor Revival style cottages, Greek Revival houses, Victorian cottages, and Queen Anne Victorian style houses. There is also a scattering of apartment houses, predominantly in the Tudor Revival style.

The majority of residential buildings in the Greater Downtown Area generally fall into three stylistic categories: Victorian, early twentieth century bungalow/Craftsman or gable front forms, and a mix of mid-twentieth century styles. There are also isolated examples of Greek Revival and other 19th century styles. Most of the residential resources are of frame construction.

Victorian dwellings were typically built between circa 1880 and 1915 and reflect national architectural trends. Typical variants including larger houses with hipped cores with cross gable projections and smaller cottages including gable-front-and wing, gable front, side gable, massed plan, and ell and tee plans. Stylistically, the houses are loosely based on Queen Anne patterns but generally of a more folk character with common decorative details including decorative wood shingles, windows and vent combinations in gable ends, turned or sawn decorative trim, and turned or chamfered porch posts occasionally with simple gingerbread trim.

Early twentieth-century bungalow/Craftsman or gable front form dwellings are scattered throughout the city. Bungalows and gable fronts tend to be relatively simple in design and detailing with many exhibiting simple Craftsman style details such as exposed rafter ends, angle bracketed eaves, porch pillars or supports on pedestals and apron walls. A number of examples are stylistically more developed and can be classified as good examples of the Craftsman style.





Typical House Types, Druid City Historic District

Top-Bottom, Left-Right: modest gable-front bungalow (circa 1925), 1204 Queen City Ave.; Tudor cottage (circa 1920), 2017 11th St.; Greek Revival (circa 1835), 21st Ave.; Victorian (circa 1895), 820 20th Ave.; Victorian cottage (circa 1895), 1928 7th St.; Tudor style apartment building (circa 1925), 1926-1930 8th St.

Greensboro/Bryant Drive

The Greensboro/Bryant Drive Planning Sub-area retains only scattered historic resources. The Tuscaloosa First United Methodist Church and the First Presbyterian Church visually dominate the northwest corner of the area. Other prominent landmarks in this part of the city include: the Battle-Friedman House (1835, National Register); the Searcy House (1904, National Register) at 815 Greensboro Avenue, and the Jemison House (circa 1862, National Register) on Greensboro Avenue.



Landmarks in the Greensboro/Bryant Drive Planning Sub-Area, From Top, Left to Right: First United Methodist Church; First Presbyterian Church; Battle Friedman House; Jemison House;

South 22nd Avenue

The South 22nd Avenue Planning Sub-area retains a number of historic resources that interspersed with modern development. While the concentration appears to be insufficient to recommend either local or National Register designation, the buildings represent a historical grouping that warrants recognition, preservation, and revitalization. There are also three notable buildings in this area: the Tuscaloosa High School which appears to be eligible for the Alabama Register; the Hunter's Chapel A.M.E. Zion Church which may be eligible for the National Register; and the Dearing-Swaim House at 2111 14th Street which is located in the Druid City Historic District.







South 22nd Avenue Planning Sub-Area, From Top, Left to Right: Top: 1322 22nd Ave. (ca. 1915); 1320 22nd Ave. (ca. 1915); 1442 22nd Ave. (ca. 1925); Middle: Hunters Chapel A.M.E. Zion Church and the Dearing-Swaim House; and Bottom: Tuscaloosa High School (circa 1925)

Lurleen Wallace

The area between Lurleen B. Wallace Drives North and South (the Lurleen Wallace Planning Sub-Area) has generally lost much of its historic character, as many blocks have been developed with modern restaurants and other highway-related business. The block roughly bounded by University Boulevard and 7th Street is potentially eligible as part of a proposed revision to the boundaries of the Downtown Tuscaloosa Historic District.



Commercial Properties Between University Boulevard and 7th Street, From Top, Left to Right: 2501 University Blvd.; 2523-2529 University Blvd.; 2504 7th St.; and 2501 7th St.

Capital Park

The Capital Park Area includes the locally designated Capital Park Historic District and a surrounding residential area to the south. The historic district encompasses the old Alabama Capital site, the Old Tavern, the McGuire-Strickland House, and two other houses. There are three sites that are individually listed in the National Register in this area: the Old Tuscaloosa County Jail (circa 1839), 2803 6th Street; the Wheeler House (circa 1890) 2703 7th Street; and the Searcy House (circa 1830), 2606 8th Street.



Capital Park, Left to Right:

Old State Capital (circa 1827), Old Tavern (circa 1827), and Wheeler House, and the McGuire-Strickland House (circa 1820)



National Register Listings in Capital Park, Left to Right: Old Tuscaloosa County Jail, Wheeler House, and Searcy House

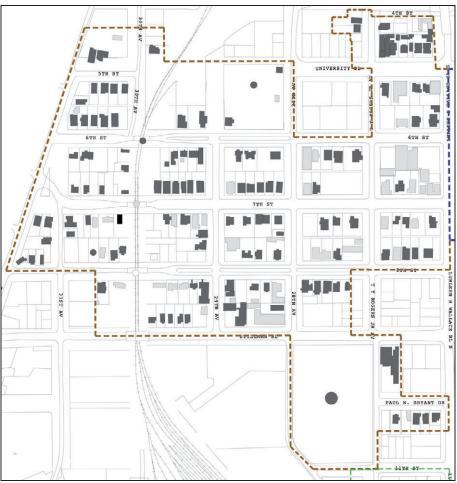
The remainder of this planning sub-area is typified by a mix of larger and smaller scale Victorian dwellings interspersed with bungalows. Although architecturally similar to the adjacent MLK sub-area, the resources in Capital Park tend to be, on average, somewhat more architecturally sophisticated. The railroad cut is also a major visual demarcation between the two areas. A potential National Register Historic District in Capital Park area was identified by the survey. While the potential district extends westward into MLK, further evaluation of the area to the west of MLK is needed to determine whether or not two districts are indicated. In any case, it is recommended that the potentially National-Register eligible portion of the Capital Park sub-area be locally designated by the City of Tuscaloosa Historic Preservation Commission. This designation will help to ensure that the historic architectural character of the neighborhood is preserved and should help to stabilize and enhance property values.



Selected Historic Resources in the Capital Park Sub-Area, Left to Right: 2626 University Blvd. (circa 1890); 2620 University Blvd. (circa 1905); and Maxwell-Hellums House (circa 1905), 2703 6th St.



Selected Historic Resources in the Capital Park Sub-Area, Left to Right: House on 7th St. (circa 1890); 2715 8th St. (circa 1890); 2723 8th St. (circa 1920); 2920 7th St.; House on 7th St. (circa 1885)



Potential Historic District

MLK

Predominantly developed with bungalows and scattered small-scale Victorian cottages, the MLK Planning Subarea is architecturally similar to Capital Park, although with a larger percentage of bungalows and with resources that tend to be architecturally more modest in both design and scale. The street grid of the adjacent Capital Park area continues through MLK. However the railroad cut is a major visual demarcation between the two areas. This, coupled with the noticeable change in architectural character between the two, suggests that they be treated as two distinct districts. While the street pattern shifts to the west of Martin Luther King Boulevard, additional historic resource survey work in that area is recommended to determine the appropriate boundaries of any potential historic district that might include resources from the MLK Planning Sub-area.



Houses in the MLK Sub-area, From Top, Left to Right: 3106 8th St.; 708 31st St.; 3113 7th St.; 3027 7th St.; 3022 6th St.; 3014 6th St.; 509 Martin Luther King Jr. Blvd.

Stillman

Three significant individual historic resources are located within the Stillman Planning Sub-Area: the National Register-listed Murphy African-American Museum at 2501 Paul W. Bryant Drive; the National Register-listed First African Baptist Church; and the Greenwood Cemetery which is individually eligible for the National Register. A small scattering of modest older dwellings and commercial buildings is located to the south of Eleventh Street. None of the buildings possesses a level of significance sufficient for individual listing in the National Register, nor does the grouping retain sufficient integrity to be considered as a district. However, many of the houses are of modest historic character and worthy of repair and preservation.



Murphy African-American Museum, 2501 Paul W. Bryant Drive



First African Baptist Church, 2621 9th Street



Greenwood Cemetery, 9th St., southwest corner 27th Ave.



Buildings South of 11th Street, From Top, Left to Right: 2601 11th St.; 2623 11th St.; 2628 Twelfth St.; 2625 Twelfth St.; Commercial Buildings on 27th St.

Historic Preservation Resources

City of Tuscaloosa Historic Preservation Commission (City Commission, Regulatory)

Tuscaloosa's historic resources make an important contribution to the city's character, economy and quality of life. In recognition of this, the City of Tuscaloosa officially designates local historic districts and has established a design review process to help insure the preservation of the character of these districts. Within each historic district, all projects that result in exterior changes to buildings or their settings are required to obtain a "certificate of appropriateness" from the Tuscaloosa Historic Preservation Commission before a building permit may be issued. The Commission is a city board consisting of nine members nominated by the mayor and appointed by the city council. As property owners and members of the community themselves, commission members recognize their responsibility to promote the commission's purposes through a cooperative and reasonable approach to working with applicants and the owners of the city's historic resources. Through their efforts, the city's historic preservation ordinance has proven to be a highly successful tool for maintaining and enhancing both the character and value of the designated historic neighborhoods since its adoption in 2004.

Tuscaloosa County Preservation Society (Nonprofit, Advocacy Group)

The Tuscaloosa County Preservation Society is a private advocacy organization that was founded in 1966 to preserve and promote Tuscaloosa County's historic resources. The Society's mission is to "develop an awareness and appreciation of the historical and cultural heritage of our community." Specific objectives of the Society include: 1) identifying and preserving historic structures and sites; 2) maintaining an endangered structures list and seeking preservation solutions for these structures; 3) promoting heritage education and awareness; 4) maintaining information files regarding the heritage of the community; 4) promoting heritage tourism; and 5) working with local governments and agencies to promote historic preservation. The Society operates and maintains four historic landmarks: The Old Tavern, the Battle-Friedman House, the McGuire-Strickland House and the Murphy African-American Museum. The TCPS Research Library, which features collections focusing on local history and local architecture, is housed in The Old Tavern.

Heritage Commission of Tuscaloosa County (Nonprofit, Advocacy Group)

The mission of the Heritage Commission of Tuscaloosa County is to advocate and promote preservation of the area's history and heritage. They are developing an electronic archive to provide information and imagery over the internet to bring closer understanding and appreciation of local history and historic resources. Secondarily, the Heritage Commission seeks to provide information and assistance on historical matters, and to promote preservation-oriented solutions.

Original City Association (Neighborhood Association, Advocacy Group)

According to their website, the Original City Association acts as a representative organization for the families and individuals who live in the Downtown Neighborhoods of Tuscaloosa. They organize events (monthly meetings, special meetings, picnics, and call programs) and employ mediums (website, e-mail campaigns, newsletters, advertising, and attendance at political and administrative City, County, State and other relevant meetings) to provide communication and information sharing opportunities for members, neighborhoods, and interested parties about issues, concerns, and opportunities facing the Downtown Neighborhoods, They also act as a focal point for governmental officials and others who wish to reach citizens of the Downtown Neighborhoods in an efficient and effective manner

Alabama Historical Commission (State Agency, Some Regulatory Authority)

The Alabama Historical Commission is the state agency charged with safeguarding Alabama's historic buildings and sites. Created by an act of the state legislature in 1966, it consists of 20 members appointed by the Governor, or serving ex officio, who represent a broad cross section of Alabamians. The Commission acts as the statewide partner for a variety of federal historic preservation programs, including: the National Register

of Historic Places; Certified Local Governments; the rehabilitation tax credit program; and Section 106 and other environmental reviews. In addition, the commission holds conservation easements and also operates a number of historic sites across the state.

Alabama Trust for Historic Preservation (Nonprofit, Advocacy Group, Statewide)

The Alabama Trust for Historic Preservation is a statewide advocacy group for historic preservation. The Alabama Trust is Alabama's only statewide historic preservation organization available for membership. The Alabama Trust is a Statewide Partner of the National Trust, and the two organizations have a strong ongoing relationship. The Alabama Trust also works closely with the AHC, a state agency, to present the annual preservation conference and other workshops. While the National Trust represents preservation interests at the national level, the Alabama Trust's focus is on the needs of Alabama. As a grassroots citizens' group, the Alabama Trust provides a statewide voice for preservation efforts. The Alabama Trust assists local groups around the state in seeking viable alternatives to demolition and making presentations to public officials concerning the value of preservation.

National Trust for Historic Preservation (Nonprofit, Advocacy Group, National)

The National Trust for Historic Preservation is a national advocacy group for historic preservation. Supported by individual and corporate members, the National Trust works with statewide and local partners to "advocate for public policies that benefit historic preservation by: passing legislation and implementing policies that preserve the historic and cultural fabric of our nation's communities; protecting historic and cultural resources from inappropriate legislation, regulatory rulings, or court decisions that hinder preservation; preserving community input in the policy-making process; and researching and documenting best practices and model preservation policies." Headquartered in Washington, the National Trust has six regional offices including the Southern Regional Office in Charleston.

Historic Preservation Tools

National Register of Historic Places

The National Register of Historic Places is a listing administered by the U. S. Department of the Interior, National Park Service. Its purpose is to recognize and promote the places that are important in American history, architecture, and/or culture. The National Register program has strict requirements regarding eligibility and the documentation required for eligibility. Listing of a property or a district on the National Register does not require property owners to obtain approval for changes to their properties unless they are using federal or state funding, licensing or assistance.

Benefits of National Register Designation

Recognition can enhance property values

While National Register designation does not carry with it the documented economic benefits associated with local historic districts that have design review controls, the recognition of properties through National Register listing often provides a degree of exclusivity that can enhance value. In this regard, the finite nature of National Register designation is similar to the value people place on antiques and collectables.

• Special Property Tax Assessment

Section 40-8-1 of the Code of Alabama includes within the Class III designation of property taxed at ten percent of assessed ratio historic buildings and sites regardless of the use to which such property is put. Historic properties are defined as "all buildings or structures (i) determined eligible by the state historic preservation officer for listing on the National Register of Historic Places; or (ii) located in a registered historic

district and certified by the United States Secretary of the Interior as being of historic significance to the district."

• Federal Tax Incentives.

There are two primary tax incentives offered by the federal government.

20% tax credit – A federal tax credit for the rehabilitation of historic income-producing buildings in the amount of 20% of the cost of rehabilitation is available for qualifying expenditures involving National Register-listed properties. At present, this program does not apply to owner-occupied dwellings. All work must comply with the Secretary of the Interior's Standards for Rehabilitation.

Conservation easements – Conservation easements are a very effective historic preservation tool. In donating an easement, a property owner transfers certain development rights in their property to a qualified charitable or governmental entity. Typically this involves the recipient organization having review authority over changes the exterior of a historic building, but easements can also limit other types of development on the site. The Internal Revenue Service has recognized that the donation of these rights impacts the value of the property and recognizes this value as a charitable deduction against federal income tax. In most cases the easement donor can deduct the value of the easement for up to thirty-percent of their adjusted gross income in a single year. Any excess value of the deduction may be carried forward up to five years. The value of the easement is based on the difference between the appraised fair market value of the property prior to conveying the easement and its value after the easement restrictions have been put in place. Under most circumstances the value of an easement depends upon the property's development potential, but in most cases the Internal Revenue Service (IRS) guidelines suggest that the value be in the range of ten to fifteen percent of the value of the property. A professional appraiser with specific experience working with historic preservation easements should be consulted. Federal estate taxes for property heirs may be reduced because the fair market value of the property was reduced during the donor's lifetime by the easement restrictions.

Local Historic Districts

One of the most effective and commonly used historic preservation tools is the local designation of historic districts. Alabama law allows communities to designate local historic districts and landmarks and to make the alteration and/or demolition of those resources subject to the review and approval by a municipal commission. The City of Tuscaloosa has established such a commission and the commission has jurisdiction over several historic districts.

The use of design review in historic districts is hardly a new concept, having been first successfully adopted in Charleston in 1931. Since that time, thousands of communities all across America have implemented similar programs and they have proven to highly beneficial, not only in preserving the character and livability of those communities but also by stabilizing and often increasing property values. While there is sometimes a trade-off that individual property owners must make between their ability to make changes to their properties and the benefits of historic designation, the cumulative experience of historic designation in America has been overwhelmingly positive.

In many communities, local historic district designation has been very successful in enhancing the historic character of neighborhoods and in promoting the stability of property values. It is important to state again that local districts and landmarks are designated differently from those listed in the National Register. While many communities adopt boundaries for their local historic districts that are the same as their National Register districts, it is not essential that they be the same. Design review, through a mandatory process involving a historical and architectural review board occurs only within locally designated historic districts. Where such a process has been adopted, property owners typically must comply with the Secretary of the Interior's Standards for Rehabilitation for all exterior work that is visible from a public street. In such districts, a review board examines proposals and comments on the appropriateness of proposed work.

Local historic districts can take several forms. The most effective type of district from a historic preservation standpoint is a district with design review control, as mentioned above. Many communities are also experimenting with other types of designation and design review. The use of "conservation districts" which promote a looser set of design criteria is an example. Another approach is to utilize a review board where compliance by the applicant is voluntary. This approach typically requires an applicant to appear before the review board to discuss his or her proposal, even though the applicant is not required to follow the board's recommendations. While this is perhaps the least effective method for preserving a district, the process often works very well, as applicants and the review boards often work cooperatively to find a solution that works for both the applicant and the community.

Benefits of Local Historic District Designation

• Local historic districts protect against incompatible development through a design review process that requires a certificate of appropriateness be issued by an appropriate review board before alterations can be made to properties within designated historic districts or to those that have been individually designated.

• Provides alternatives to the inappropriate alteration or demolition of historic resources.

• Stabilizes or enhances property values – Several technical studies of the economic impact of local historic designation and design review have now been completed and they have consistently shown that properties in locally designated historic districts appreciate faster than in neighborhoods without this protection. Similar findings were documented in a study by the Alabama Historical Commission entitled "Property Value Appreciation for Historic Districts in Alabama."

Planning & Zoning Tools

Effective community preservation strategies must be integrated with other aspects of the community planning process. In many communities, planning and zoning ordinances based on suburban models often do not adequately take into consideration the traditional development pattern of historic communities. As a result, the application of these regulations to historic districts results in conflicts between the purposes of the various ordinances. Often it is not be possible to recreate the historic pattern of development within the historic area under municipal planning and zoning ordinances. This can cause particular problems when new construction is proposed to fill vacant lots or to replace historic resources that are lost. In order to meet setback requirements and other criteria of the zoning ordinance, the new development is forced to be inconsistent with the surrounding historic properties. Coordinating historic preservation tools with planning and zoning ordinances can allow the traditional development pattern in historic districts to continue.

A number of tools can be integrated into planning and zoning ordinances to promote historic preservation.

Exceptions. One simple tool is to include language that allows the appropriate board to grant reasonable exceptions to planning and zoning ordinance provisions that might adversely impact historic properties. Some communities find it useful for their historic preservation commissions to review and make recommendations to the appropriate planning or zoning boards regarding exceptions that might be necessary to preserve a particular historic resource.

Incentives. All planning, zoning and historic preservation ordinances are designed to enhance the general welfare of the public through their implementation. It is therefore appropriate in many circumstances to allow greater flexibility for historic resources in recognition of their special circumstances. In some cases, incentives might be used to offset the economic disadvantage a historic property suffers when the preservation of historic resources on that property restricts development potential that might otherwise be allowable on a similar property without a historic resource. Incentives might also be used to help encourage the preservation of historic resources by helping to offset the cost of rehabilitation. Incentives that have been successfully used by other communities have included density bonuses, lot coverage bonuses, additional allowable uses (bed and breakfast units, accessory dwellings or offices, etc.), and exemptions for pre-existing historic conditions.

Easements

A historic preservation easement is a means by which the owner of a historic building can insure its preservation while at the same time retaining possession and use of the building. Through an easement, a property owner transfers to another party certain rights and privileges pertaining to that property. The historic preservation easement is in the form of a deed, granted in perpetuity to a qualified recipient organization which specifies the restoration and maintenance requirements for the building, imposes restrictions upon modifications to one or more facades of the building, and provides for monitoring and enforcement of the easement.

Typically, historic preservation easements involve physical maintenance and possible alterations to a historic building's facade, and/or other features. Easements generally do not involve restrictions on the use of the property. Easements can be donated by a property owner to a qualified entity, can be purchased from an owner by a qualified entity, or can involve partial donations and purchase arrangements. Typically, those donating easements either do so because of their interest in preserving a particular property or for the tax benefits such a donation can generate. The donation of an easement to qualified nonprofit or governmental entity can qualify the donor a tax deduction from federal income taxes based on the easement's value as a charitable contribution. Easements can also be purchased by qualified entities or, more commonly, can be placed by such an entity that has acquired a historic property and places the easement as a condition of the property's resale. this latter situation is commonly used by revolving funds.

The gift of an historic preservation easement may have income, gift, estate, and real-property tax consequences that may be beneficial to the donor of the easement. The determination of the tax consequences of a gift of a historic preservation easement is made by the donor, assisted by their attorney and tax advisor, and the appropriate taxing authorities. A qualified independent appraisal must be made of the value of the easement and must conform to the requirements for a qualified appraisal as set forth in the Internal Revenue Code.

While any suitable historic building can be the subject of a preservation easement, Internal Revenue Code regulations restrict charitable deductions for easement contributions to properties individually listed on the National Register of Historic Places or certified as contributing to a National Register Historic District. An easement can be for any length of time the parties agree to. However, the Internal Revenue Code allows charitable deductions to be taken only for easements donated in perpetuity.

The tax consequences of a gift of an easement are, for the most part, directly related to the value of the gift. The value of an historic easement is equal to the loss in value of a property which results from subjecting the property to the restrictions imposed in the easement. This value should be determined by an independent qualified real estate appraiser who is familiar with historic preservation easements.

Revolving Funds

A typical historic preservation revolving fund is established for the purpose of purchasing or accepting donations of historic real estate. The properties are then sold to purchasers who agree to maintain and preserve the properties, often through the use of conservation easements placed on the property at the time of sale. The proceeds of the sale are returned to the fund to be used for subsequent purchases.

Unlike regulatory historic preservation tools, the revolving fund works through the marketplace. When coupled with regulatory tools, they provide an alternative for property owners whose projects might be at odds with aspects of the design review process. More importantly, a revolving fund can be a proactive tool in that it can be used to acquire properties that might pose difficult preservation challenges. Appropriate rehabilitation and reuse strategies can then be developed and implemented either through action of the revolving fund or by reselling to a purchaser who agrees to improve the property in accordance with a specified development plan.

Revolving funds can be established by nonprofit or governmental entities. Successful revolving funds have been used to restore buildings and revitalize neighborhoods in Charleston, Beaufort, Savannah, and many other cities across the nation.

Capital for revolving funds is often raised by private donations of cash or property or through a variety of municipal funding avenues such as bond issues or special taxes. Since the purpose of a revolving fund is to revolve, the assets of a successful fund should grow over time or at the very least not diminish. Careful management of such a fund should generally make it possible to purchase and resell properties subject to conservation easements without losing money on them. Donations and fundraising can be used to supplement the fund for the purchase of properties that might have a high preservation priority but that might otherwise lose money on resale.

Main Street Program / Façade Grant Program

These programs are addressed within other components of the Greater Downtown Study and are both excellent preservation tools that could benefit Tuscaloosa.

Justification for Use of Historic Preservation as an Economic Revitalization Tool

Federal Tax Incentives

A twenty percent federal tax credit is available for the rehabilitation of historic income-producing buildings. The program has been successfully used for more than two decades to rehabilitate thousands of buildings all across America. In 2006 alone, the program generated 1,253 projects nationally representing \$4.08 billion in private investment. From an economic development perspective, this figure is more significant in that it leveraged private investment by more than five to one and had significant collateral benefits in terms of job creation and income and property tax generation.

The Federal Historic Preservation Tax Credit Program provides federal income-tax incentives for the rehabilitation of historic income-producing properties. The Tax Reform Act of 1986 created a 20% tax credit for the substantial rehabilitation of commercial, agricultural, industrial, or rental residential buildings certified as historic. A tax credit differs from a tax deduction in that a credit may be subtracted directly from federal income taxes owed, whereas a deduction lowers the amount of income subject to taxation. The Tax Reform Act also provides for a 10% credit for the rehabilitation of non-historic buildings that were constructed prior to 1936 that are rehabilitated for non-residential uses. The 10% credit cannot be used on buildings that are listed in the National Register or that contribute to a listed district.

To qualify for the federal investment tax credit, a property owner must meet a number of requirements. First, the building must be a "certified historic structure." To be certified, the building must be listed individually in the National Register of Historic Places or be a contributing part of a historic district that is either listed on the National Register or certified as eligible for the National Register. Downtown Tuscaloosa has a wealth of historic buildings that can qualify for the federal rehabilitation tax credit program by virtue of their listing in, or eligibility for listing in, the National Register of Historic Places.

The building must also be used for an income-producing purpose such as rental-residential, commercial, agricultural, or industrial uses. Owner-occupied dwellings do not qualify for the credits. The rehabilitation must also be qualified as a "certified historic rehabilitation." To meet this requirement, the work must be consistent with the Secretary of the Interior's "Standards for Rehabilitation" and "Guidelines for Rehabilitating Historic Buildings." The standards are written to allow for the adaptive reuse of a building, including changes required to meet modern code and use requirements, as long as the work does not alter important features of the building that define its historic character.

The project also has to meet a "substantial rehabilitation" test. To be considered a substantial rehabilitation, the project must cost at least \$5,000 and be greater than or equal to the adjusted basis of the property (generally the current depreciated value of the building minus the land value). The work typically must be completed

within a two-year period but phased projects can be extended to up to five years if the plans and specifications are approved in advance of construction.

Anyone considering using the federal tax incentives is strongly encouraged to consult with a qualified tax advisor to make sure that their tax situation will qualify as there are a number of limitations. Those interested should also consult with the staff of the Alabama Historical Commission or a qualified historic preservation consultant familiar with tax credit projects to assess whether planned work will qualify.

The federal tax credits remain one of the most effective and successful incentives for the rehabilitation of historic income-producing properties.

Tourism

Tourism is another important area where historic preservation and economic development meet. A study of the economic impact of historic preservation in Florida found that heritage tourism generated more revenue for the state than did golf/tennis, cultural events and festivals, National and State Parks, sporting events, and gambling. Perhaps more importantly, various studies have shown that heritage-related tourists tend to stay longer and spend more money than other types of tourists. Downtown Tuscaloosa has a unique potential tourism market both due to its location along the Black Warrior River and its proximity to the University of Alabama.

Stabilization/Enhancement of Property Values

The stabilization and enhancement of property values is another economic development aspect of historic preservation. Property values in local historic districts with design review commissions tend to rise significantly faster than their surrounding general real estate markets. A study that compared properties in Montgomery, Decatur, Birmingham, Hunstville, Mobile, Talladega, and Selma found that "historic designation has a positive and substantial impact on the value of properties located in a historic neighborhood."

Recommendations

Modifications to the Downtown Tuscaloosa Historic District

The Downtown Tuscaloosa Historic District has lost a number of its contributing resources in recent years. Several buildings have been, or are proposed to be, demolished as part of the redevelopment that will take place for the new Federal building and include: two buildings on the east side of Block #4, all of the buildings on Blocks #5 and #6, and two buildings at the southeast corner of Block #2. As a result, it is recommended that the Downtown Tuscaloosa Historic District nomination be revised once these demolitions have been completed. This revision should adjust the district's boundaries to delete portions of Blocks #2 and #4 and all of Blocks #5 and #6. The boundaries should also be expanded to the west as shown on the accompanying map. In addition, the contributing and noncontributing status of all resources within the district should be reevaluated to reflect current conditions and an expanded period of significance. It is recommended that the period of significance for the district be extended to at least 1959. In addition, the revised nomination should document and include any resources within the area that may have significance to local Civil Rights history and if such resources remain the period of significance should be structured to accommodate their inclusion.

Design review should also be implemented within the Downtown Tuscaloosa Historic District. Local designation by the City of Tuscaloosa Historic Preservation Commission would be the most effective means of protecting and enhancing property values within the district. The process is already in place and has proven effective in the city's residential districts. Specific design review guidelines should be established for the downtown area that respond both to its commercial architectural character and the nature of downtown redevelopment. Please see the discussion of local historic designation and design review elsewhere in this report.

Possible Residential Historic Districts

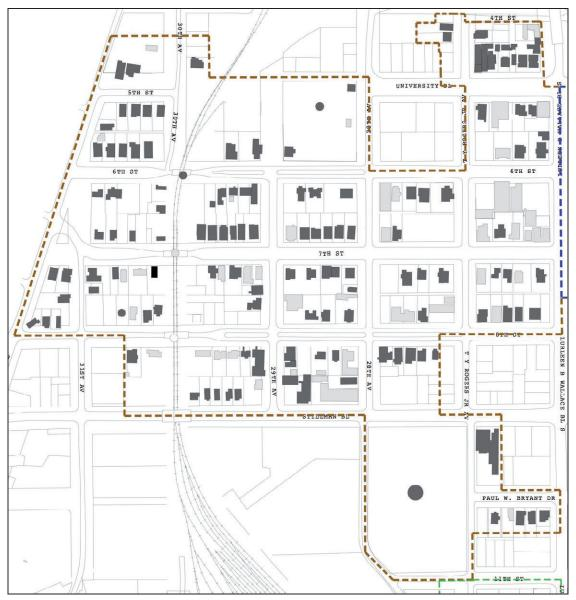
The residential area to the west of the Downtown Tuscaloosa Historic District retains a sufficient concentration of late-nineteenth to mid-twentieth century buildings to warrant historic designation and some form of design review protection. The area appears to be eligible for the National Register. Despite the conversion of many of its resources to commercial use and the construction of scattered modern buildings, the character of the area is still residential in scale and appearance with small-scale houses typically retaining integrity of setting. The area is visually divided into two subsections by the railroad cut and the character of resources in each of these sub-areas is somewhat different. These sub-areas generally correspond to planning sub-areas identified as Capital Park and MLK. The western boundary of the MLK sub-area is shown as Martin Luther King Boulevard (the western boundary of this project area). While the street pattern in the areas to the west of Martin Luther King Boulevard is dissimilar to that of the MLK sub-area, additional historic resource survey work is recommended to determine if the boundaries of any potential historic district should extend to the west of that street.

Potential District Maps. Dashed line indicates proposed district boundary. Solid line indicates existing district boundary.

Revised Downtown Tuscaloosa Historic District



Possible Residential Historic District West of Lurleen Wallace Ave.



Potential Individually National Register Eligible Resources

Additional historical research and evaluation is recommended for the following resources that may be potentially National Register eligible (pictured below top to bottom, left to right):

- 1) *Hunters Chapel A.M.E. Zion Church* (site #280), 1105 22nd Avenue.
- 2) **Tuscaloosa First United Methodist Church** (site #373). 800 Greensboro Ave.
- 3) *First Presbyterian Church* (site #374). 900 Greensboro Ave.
- 4) **Greenwood Cemetery** (site #100). 9th St., SW cor. 27th Ave.
- 5) **St. John the Baptist Catholic Church** (site #185). 815 Lurleen Wallace Blvd.





Conservation Areas/Scattered Resources



APPENDIX A

National Register of Historic Places

- Bama Theatre-City Hall Building, 600 Greensboro Ave.
- Battle-Friedman House, 1010 Greensboro Ave.
- City National Bank, 2301 University Blvd.
- Collier-Overby House, SE corner of 9th St. and 21st Ave.
- Downtown Tuscaloosa Historic District, Bounded by 4th St., 22nd Ave., 7th St., and Greensboro Ave.
- Druid City Historic District, Bounded by Queen City Pk., 16th St., 15t St., and 21st Ave.
- First African Baptist Church, 2621 9th St.
- Guild-Verner House, 1904 University Ave.
- Jemison, Robert, Servants' House, 2303 13th St.
- Jemison-Vandegraaff House, 1305 Greensboro Ave.
- Murphy--Collins House, 2601 Paul Bryant Dr.
- Old Tuscaloosa County Jail, 2803 6th St.
- Queen City Pool and Pool House, Jct. of Queen City Ave. and Riverside Dr.
- Searcy House, 815 Greensboro Ave.
- Searcy House, 2606 8th St.
- Wheeler House, 2703 7th St.

Alabama Register of Landmarks and Heritage

- Alabama Great Southern Railroad Station, 2105 Greensboro Avenue
- Bama Theater (City Hall), 600 Greensboro Avenue (NRHP)
- Brown House, 903 Greensboro Avenue
- Christ Episcopal Church, 605 25th Avenue
- Drish House, 2300 17th Street
- Eighth Street Historic District (21 buildings)
- Fitts, Alston, House, 1506 University Boulevard
- Greenwood Cemetery, 9th Street and 27th Avenue SW
- Jemison-Borghese House, 2303 13th Street (NRHP)
- Kennedy-Foster House, 1842 25th Avenue
- Maxwell-Richardson-Hellums House, 2703 6th Street
- Murphy, Will, House (Murphy/Collins Hse), 2601 Paul Bryant Dr, (NRHP)
- Saint John The Baptist Catholic Church, 800 25th Avenue
- Searcy House (Old Library), 815 Greensboro Ave. (NRHP)
- Tuscaloosa City Hall (Old Post Office), 2201 University Blvd
- V.F.W. Club, 2803 6th Street

HABS/HAER

- Alston Building, 2400 Sixth Street
- Louisville & Nashville Railroad Depot, 301 Greensboro Avenue
- Town of Tuscaloosa, 2300 Block University Boulevard
- Old Alabama State Capital, Broad Street
- Jemison-van de Graaf-Burchfield House, 1305 Greensboro Avenue
- Christ Episcopal Church, 605 Twenty-fifth Avenue
- Thomas Prince House, University Boulevard
- Scott-Moody House, 1925 Eighth Street
- Dearing House, 2111 Fourteenth Street
- Eddins House, 919 Greensboro Avenue
- Gluck House, 2021 Seventh Street
- Martin-Randolph-Marlowe House, 816 Twenty-second Avenue
- Duffies Tavern, 2800 Twenty-eighth Avenue
- E. N. C. Snow House, 2414 Eighth Street
- Collier-Whitt-Boone House, 905 Twenty-first Avenue
- · Gulf, Mobile & Ohio Railroad Bridge, Spans Black Warrior River between Northport & Tuscaloosa
- Alfred Battle Home, Greensboro Avenue

Properties Surveyed (Outside of Downtown Area)

ddress	Name	Site
3rd St., 1809	House, Not Named	
	Rose Apartment House	
	House, Not Named	
	House, Not Named	
	House, Not Named	
	Alambama Power Co. Bus Garage	
	Alambama Power Co. Supply Hse	
	House, Not Named	
	House, Not Named	
	House, Not Named	
	Searcy Apartments	
	Fire Station No. 1	
th St., 2600	House, Not Named	17
th St., 2610	House, Not Named	
th St., 2703	Maxwell-Hellums House	
	House, Not Named	
	House, Not Named	
	House, Not Named	
	Alabama Capitol	
	House, Not Named	
	House, Not Named	
	McGuire-Strickland House	
	House, Not Named	
	House, Not Named	
	Clinton, Mary, House	
	House, Not Named	
	,	
•	House, Not Named	
	Brown-Rice House	
th St., 1917	House, Not Named	336
th St., 1927	House, Not Named	338
	House, Not Named	
	House, Not Named	
	Commercial Building, Not Named	
	Commercial Building, Not Named	
	Lime-Cola Bottling Co	
	Commercial Building, Not Named	
	House, Not Named House, Not Named	
	House, Not Named	

Tuscaloosa, Alabama • Greater Downtown Study • Historic Resource Survey Report

7th St., 2617.	Hou	use, N	Vot	Named		62
	Hou					
	Hou					
	Whe					
	Hou					
	Hou					
	Hou					
	Hou					
	Hou					
	Hou					
7th St., 2810.	Hou	use, N	Vot	Named		43
7th St., 2816.	Hou	use, N	Vot	Named		42
7th St., 2820.	Hou	use, N	Vot	Named		41
	Hou					
	Hou					
	Hou					
	Hou					
	Hou					
	Hou					
7th St., 2917.	Hou	use, N	Vot	Named		40
	Hou					
	Hou					
	Hou					
	Hou					
	Hou					
7th St., 3024.	Hou	use, N	Vot	Named		146
7th St., 3027	Hou	use, N	Vot	Named		145
7th St., 3107.	Hou	use. N	Not	Named		142
	Hou					
	Hou					
	1916 Hou					
	Hou					
8th St., 1925.	Jenl	kins,	Jar	nes, Ho	ouse	329
8th St., 1926-	1930 Hou	use, N	Vot	Named		330
8th St., 2003.	Hou	use. N	Not	Named		318
	Hou					
	Hou					
	Hou					
8th St., 2616.	Hou	use, N	lot	Named		84
8th St., 2628.	Hou	use, N	lot	Named		83
8th St., 2709.	Hou	use, N	lot	Named		78
8th St., 2715.	Hou	use, N	Vot	Named		79
	Hou					
	Hou					
	Hou					
	Hou					
	Hou					
	Hou					
8th St., 2810.	Hou	use, N	Vot	Named		69
	Hou					
	Hou					
	Hou					
	Hou					
	Drui	Id Fu	ner			

08th St., 2915	House, Not Named	
08th St., 3002		
08th St., 3006		
08th St., 3009		
08th St., 3014		
08th St., 3105	. House, Not Named	135
08th St., 3106	. House, Not Named	140
08th St., 3109		
08th St., 3110		
09th St., 1918		
09th St., 2009		
09th St., 2030	. House, Not Named	313
09th St., 2312	. Co. Agricutural Activites Bld.	376
09th St., 3108		
11th St., 2007		
11th St., 2008		
11th St., 2010	. House, Not Named	304
11th St., 2011	. House, Not Named	295
11th St., 2012	. House. Not Named	303
11th St., 2013		
11th St., 2015		
11th St., 2017		
11th St., 2207		
11th St., 2209	. House, Not Named	238
11th St., 2211	House, Not Named	239
11th St., 2216		
11th St., 2306		
11th St., 2413		
11th St., 2415		
11th St., 2421	. House, Not Named	199
11th St., 2605	House, Not Named	106
11th St., 2607		
11th St., 2615		
11th St., 2623		
		225
12th St., 2210	. House, Not Named	230
12th St., 2301	. House, Not Named	226
12th St., 2301 12th St., 2311	. House, Not Named . House, Not Named	226 227
12th St., 2301 12th St., 2311 12th St., 2415	. House, Not Named . House, Not Named . House, Not Named	226 227 193
12th St., 2301 12th St., 2311 12th St., 2415 12th St., 2417	. House, Not Named . House, Not Named . House, Not Named . House, Not Named	226 227 193 194
12th St., 2301 12th St., 2311 12th St., 2415 12th St., 2417 12th St., 2420	. House, Not Named . House, Not Named . House, Not Named . House, Not Named . House, Not Named	226 227 193 194 192
12th St., 2301 12th St., 2311 12th St., 2415 12th St., 2417 12th St., 2420 12th St., 2420 12th St., 2422	 House, Not Named 	226 227 193 194 192 191
12th St., 2301 12th St., 2311 12th St., 2415 12th St., 2417 12th St., 2420	 House, Not Named 	226 227 193 194 192 191
12th St., 2301 12th St., 2311 12th St., 2415 12th St., 2417 12th St., 2420 12th St., 2422 12th St., 2422 12th St., 2607	 House, Not Named 	226 227 193 194 194 191 114
12th St., 2301 12th St., 2311 12th St., 2415 12th St., 2417 12th St., 2420 12th St., 2420 12th St., 2422 12th St., 2607 12th St., 2620	 House, Not Named 	226 227 193 194 192 191 114 112
12th St., 2301 12th St., 2311 12th St., 2415 12th St., 2417 12th St., 2420 12th St., 2420 12th St., 2422 12th St., 2607 12th St., 2620 12th St., 2623	 House, Not Named 	226 227 193 194 192 191 114 112 115
12th St., 2301	 House, Not Named	226 227 193 194 192 191 114 112 115 113
12th St., 2301 12th St., 2311 12th St., 2415 12th St., 2417 12th St., 2420 12th St., 2420 12th St., 2422 12th St., 2607 12th St., 2620 12th St., 2623 12th St., 2624 12th St., 2625	 House, Not Named 	226 227 193 194 192 191 114 112 115 113 116
12th St., 2301	 House, Not Named 	226 227 193 194 192 191 114 112 115 113 116 111
12th St., 2301 12th St., 2311 12th St., 2415 12th St., 2417 12th St., 2420 12th St., 2422 12th St., 2607 12th St., 2607 12th St., 2620 12th St., 2623 12th St., 2624 12th St., 2625 12th St., 2628 13th St., 2005-2007	 House, Not Named 	226 227 193 194 192 191 114 112 115 113 116 111 285
12th St., 2301	 House, Not Named 	226 227 193 194 192 191 114 112 115 113 116 111 285
12th St., 2301	 House, Not Named 	226 227 193 194 192 191 114 112 115 113 116 111 285 286
12th St., 2301	 House, Not Named 	226 227 193 194 192 191 114 112 115 113 116 111 285 286 287
12th St., 2301	 House, Not Named 	226 227 193 194 192 191 114 112 115 113 116 111 285 286 287 245
12th St., 2301	 House, Not Named 	226 227 193 194 192 191 114 112 115 113 116 111 285 286 287 245 246
12th St., 2301	 House, Not Named 	226 227 193 194 192 191 114 112 115 113 116 111 285 286 287 246 247
12th St., 2301	 House, Not Named 	226 227 193 194 192 191 114 112 115 113 116 111 285 286 287 245 246 247 223
12th St., 2301	 House, Not Named 	226 227 193 194 192 191 114 112 115 113 116 111 285 286 287 245 246 247 223
12th St., 2301	 House, Not Named 	226 227 193 194 192 191 114 112 115 113 116 111 285 286 287 245 246 247 223 219
12th St., 2301	 House, Not Named 	226 227 193 194 192 191 114 112 115 113 116 111 285 286 287 245 246 247 223 219 222
12th St., 2301	 House, Not Named 	226 227 193 194 192 191 114 112 115 113 116 111 285 286 287 245 246 247 223 219 222 221
12th St., 2301	 House, Not Named 	226 227 193 194 192 191 114 112 115 113 116 111 285 286 287 245 246 247 223 219 222 221 122
12th St., 2301	 House, Not Named 	226 227 193 194 192 191 114 112 115 113 116 111 285 286 287 245 246 247 223 219 222 221 122 122 123
12th St., 2301	 House, Not Named 	226 227 193 194 192 191 114 112 115 113 116 111 285 286 287 245 246 247 223 219 222 221 122 122 123 121
12th St., 2301	 House, Not Named 	226 227 193 194 192 191 114 112 115 113 116 111 285 286 287 245 246 247 223 219 222 221 122 122 122 121 120
12th St., 2301	 House, Not Named 	226 227 193 194 192 191 114 112 115 113 116 111 285 286 287 245 246 247 223 219 222 221 122 122 122 121 120
12th St., 2301	 House, Not Named 	226 227 193 194 192 191 114 112 115 113 116 111 285 286 287 245 246 247 223 219 222 221 122 122 122 122 122 122 122 121 120 277
12th St., 2301	 House, Not Named 	226 227 193 194 192 191 114 112 115 113 116 111 285 286 287 246 247 223 246 221 221 122 122 122 122 122 121 120 221 221
12th St., 2301	 House, Not Named 	226 227 193 194 192 191 114 112 115 113 116 111 285 286 287 246 247 223 246 221 222 221 122 122 122 122 122 221
12th St., 2301	 House, Not Named 	226 227 193 194 192 191 114 112 115 113 116 111 285 286 287 245 246 247 223 219 222 221 122 122 122 122 221
12th St., 2301	 House, Not Named 	226 227 193 194 192 191 114 112 115 113 116 111 285 286 287 245 246 247 223 221 221 122 122 122 122 221 221 221 221 221 225 225 225 225 225 221 225
12th St., 2301	 House, Not Named 	226 227 193 194 192 191 114 112 115 113 116 111 285 286 287 245 246 247 223 221 221 122 122 122 122 221 221 221 221 221 225 225 225 225 225 221 225

14th St., 2301	. House. Not Named	213
14th St., 2305	House Not Named	214
14th St., 2308		
14th St., 2310	. House, Not Named	215
14th St., 2417		
14th St., 2420		
14th St., 2421	. House, Not Named	205
14th St., 2422		
•		
14th St., 2423	. House, Not Named	206
14th St., 2424	. House. Not Named	201
15th St., 1216		
15th St., 1216		
15th St., 2300	House, Not Named	209
15th St., 2310		
19th Ave., 401	. House, Not Named	351
19th Ave., 402	House Not Named	349
19th Ave., 403-405		
19th Ave., 404	. House, Not Named	348
19th Ave., 406	House Not Named	347
19th Ave., 505	. Building, Not Named	366
19th Ave., 618	. BJemison-Wilbourne House	343
19th St., 509		
20th Ave., 709	. House, Not Named	339
20th Ave., 804	House, Not Named	
20th Ave., 810		
20th Ave., 818	. House, Not Named	315
20th Ave., 820	House Not Named	314
20th Ave., 903		
20th Ave., 904	. House, Not Named	310
20th Ave., 905	House Not Named	322
20th Ave., 918		
20th Ave., 922	. House, Not Named	308
21st Ave., 1001	House Not Named	300
21st Ave., 1007		
		202
21st Ave., 1008	. Stillman Institute	283
21st Ave., 1019	. House, Not Named	302
21st Ave., 1019 21st Ave., 1109	. House, Not Named . Glascock-Bealle-Foster House	302 299
21st Ave., 1019	. House, Not Named . Glascock-Bealle-Foster House	302 299
21st Ave., 1019 21st Ave., 1109 21st Ave., 1118	. House, Not Named . Glascock-Bealle-Foster House . House, Not Named	302 299 279
21st Ave., 1019 21st Ave., 1109 21st Ave., 1118 21st Ave., 1209	. House, Not Named . Glascock-Bealle-Foster House . House, Not Named . House, Not Named	302 299 279 292
21st Ave., 1019 21st Ave., 1109 21st Ave., 1118 21st Ave., 1209 21st Ave., 1210	. House, Not Named . Glascock-Bealle-Foster House . House, Not Named . House, Not Named . Tuscaloosa High School	302 299 279 292 278
21st Ave., 1019 21st Ave., 1109 21st Ave., 1118 21st Ave., 1209	. House, Not Named . Glascock-Bealle-Foster House . House, Not Named . House, Not Named . Tuscaloosa High School	302 299 279 292 278
21st Ave., 1019 21st Ave., 1109 21st Ave., 1118 21st Ave., 1209 21st Ave., 1210 21st Ave., 1418	. House, Not Named . Glascock-Bealle-Foster House . House, Not Named . House, Not Named . Tuscaloosa High School . House, Not Named	302 299 279 292 278 275
21st Ave., 1019 21st Ave., 1109 21st Ave., 1118 21st Ave., 1209 21st Ave., 1210 21st Ave., 1418 21st Ave., 1418	 House, Not Named Glascock-Bealle-Foster House House, Not Named House, Not Named Tuscaloosa High School House, Not Named House, Not Named House, Not Named 	302 299 279 292 278 275 274
21st Ave., 1019 21st Ave., 1109 21st Ave., 1118 21st Ave., 1209 21st Ave., 1210 21st Ave., 1418 21st Ave., 1420 21st Ave., 1420	 House, Not Named Glascock-Bealle-Foster House House, Not Named House, Not Named Tuscaloosa High School House, Not Named House, Not Named House, Not Named House, Not Named 	302 299 279 292 278 275 274 273
21st Ave., 1019 21st Ave., 1109 21st Ave., 1118 21st Ave., 1209 21st Ave., 1210 21st Ave., 1418 21st Ave., 1418	 House, Not Named Glascock-Bealle-Foster House House, Not Named House, Not Named Tuscaloosa High School House, Not Named House, Not Named House, Not Named House, Not Named 	302 299 279 292 278 275 274 273
21st Ave., 1019 21st Ave., 1109 21st Ave., 1118 21st Ave., 1209 21st Ave., 1210 21st Ave., 1418 21st Ave., 1420 21st Ave., 1424 21st Ave., 1426	 House, Not Named Glascock-Bealle-Foster House House, Not Named House, Not Named Tuscaloosa High School House, Not Named 	302 299 279 292 278 275 274 273 272
21st Ave., 1019 21st Ave., 1109 21st Ave., 1118 21st Ave., 1209 21st Ave., 1210 21st Ave., 1418 21st Ave., 1418 21st Ave., 1420 21st Ave., 1424 21st Ave., 1426 21st Ave., 1430	 House, Not Named Glascock-Bealle-Foster House House, Not Named 	302 299 279 292 278 275 274 273 272 271
21st Ave., 1019 21st Ave., 1109 21st Ave., 1209 21st Ave., 1210 21st Ave., 1418 21st Ave., 1418 21st Ave., 1420 21st Ave., 1420 21st Ave., 1420 21st Ave., 1424 21st Ave., 1430 21st Ave., 1434	 House, Not Named Glascock-Bealle-Foster House House, Not Named House, Not Named Tuscaloosa High School House, Not Named 	302 299 279 292 278 275 274 273 272 271 270
21st Ave., 1019 21st Ave., 1109 21st Ave., 1118 21st Ave., 1209 21st Ave., 1210 21st Ave., 1418 21st Ave., 1418 21st Ave., 1420 21st Ave., 1424 21st Ave., 1426 21st Ave., 1430	 House, Not Named Glascock-Bealle-Foster House House, Not Named House, Not Named Tuscaloosa High School House, Not Named 	302 299 279 292 278 275 274 273 272 271 270
21st Ave., 1019 21st Ave., 1109 21st Ave., 1118 21st Ave., 1209 21st Ave., 1210 21st Ave., 1418 21st Ave., 1418 21st Ave., 1420 21st Ave., 1420 21st Ave., 1426 21st Ave., 1430 21st Ave., 1434 21st Ave., 905	 House, Not Named Glascock-Bealle-Foster House House, Not Named 	302 299 279 292 278 275 274 273 272 271 270 312
21st Ave., 1019 21st Ave., 1109 21st Ave., 1118 21st Ave., 1209 21st Ave., 1210 21st Ave., 1210 21st Ave., 1418 21st Ave., 1420 21st Ave., 1420 21st Ave., 1426 21st Ave., 1430 21st Ave., 1434 21st Ave., 305	 House, Not Named Glascock-Bealle-Foster House House, Not Named House,	302 299 279 279 278 275 274 273 272 271 270 312 369
21st Ave., 1019 21st Ave., 1109 21st Ave., 1118 21st Ave., 1209 21st Ave., 1210 21st Ave., 1418 21st Ave., 1420 21st Ave., 1420 21st Ave., 1424 21st Ave., 1426 21st Ave., 1430 21st Ave., 1434 21st Ave., 105 21st Ave., 1021	 House, Not Named Glascock-Bealle-Foster House House, Not Named Tuscaloosa High School House, Not Named Collier-Overby House Temerson, Charles & Sons, Building Commercial Building, Not Named 	302 299 279 272 275 274 273 272 271 270 312 369 284
21st Ave., 1019 21st Ave., 1109 21st Ave., 1118 21st Ave., 1209 21st Ave., 1210 21st Ave., 1210 21st Ave., 1418 21st Ave., 1420 21st Ave., 1420 21st Ave., 1426 21st Ave., 1430 21st Ave., 1434 21st Ave., 305	 House, Not Named Glascock-Bealle-Foster House House, Not Named Tuscaloosa High School House, Not Named Collier-Overby House Temerson, Charles & Sons, Building Commercial Building, Not Named 	302 299 279 272 275 274 273 272 271 270 312 369 284
21st Ave., 1019 21st Ave., 1109 21st Ave., 1118 21st Ave., 1209 21st Ave., 1210 21st Ave., 1210 21st Ave., 1418 21st Ave., 1418 21st Ave., 1420 21st Ave., 1424 21st Ave., 1426 21st Ave., 1430 21st Ave., 1434 21st Ave., 1055 21st Ave., 1021 22nd Ave., 1104	 House, Not Named Glascock-Bealle-Foster House House, Not Named House, Not Named Tuscaloosa High School House, Not Named Collier-Overby House Temerson, Charles & Sons, Building Commercial Building, Not Named House, Not Named 	302 299 279 279 278 275 274 273 272 271 270 312 369 284 232
21st Ave., 1019 21st Ave., 1109 21st Ave., 1118 21st Ave., 1209 21st Ave., 1210 21st Ave., 1210 21st Ave., 1418 21st Ave., 1418 21st Ave., 1420 21st Ave., 1420 21st Ave., 1420 21st Ave., 1424 21st Ave., 1426 21st Ave., 1430 21st Ave., 1434 21st Ave., 905 21st St., 301 - 305 22nd Ave., 1021 22nd Ave., 1104 22nd Ave., 1105	 House, Not Named Glascock-Bealle-Foster House House, Not Named House, Not Named Tuscaloosa High School House, Not Named Collier-Overby House Temerson, Charles & Sons, Building Commercial Building, Not Named House, Not Named 	302 299 279 279 278 275 274 273 272 271 270 312 369 284 232 280
21st Ave., 1019 21st Ave., 1109 21st Ave., 1118 21st Ave., 1209 21st Ave., 1210 21st Ave., 1210 21st Ave., 1418 21st Ave., 1418 21st Ave., 1420 21st Ave., 1424 21st Ave., 1426 21st Ave., 1430 21st Ave., 1434 21st Ave., 105 22nd Ave., 1113	 House, Not Named Glascock-Bealle-Foster House House, Not Named House, Not Named Tuscaloosa High School House, Not Named Collier-Overby House Temerson, Charles & Sons, Building Commercial Building, Not Named House, Not Named 	302 299 279 279 278 275 274 273 272 271 270 312 369 284 232 280 281
21st Ave., 1019 21st Ave., 1109 21st Ave., 1118 21st Ave., 1209 21st Ave., 1210 21st Ave., 1210 21st Ave., 1418 21st Ave., 1418 21st Ave., 1420 21st Ave., 1420 21st Ave., 1420 21st Ave., 1424 21st Ave., 1426 21st Ave., 1430 21st Ave., 1434 21st Ave., 905 21st St., 301 - 305 22nd Ave., 1021 22nd Ave., 1104 22nd Ave., 1105	 House, Not Named Glascock-Bealle-Foster House House, Not Named House, Not Named Tuscaloosa High School House, Not Named Collier-Overby House Temerson, Charles & Sons, Building Commercial Building, Not Named House, Not Named 	302 299 279 279 278 275 274 273 272 271 270 312 369 284 232 280 281
21st Ave., 1019 21st Ave., 1109 21st Ave., 1118 21st Ave., 1209 21st Ave., 1210 21st Ave., 1210 21st Ave., 1418 21st Ave., 1420 21st Ave., 1420 21st Ave., 1424 21st Ave., 1426 21st Ave., 1430 21st Ave., 1434 21st Ave., 105 22nd Ave., 1120	 House, Not Named Glascock-Bealle-Foster House House, Not Named House, Not Named Tuscaloosa High School House, Not Named Collier-Overby House Temerson, Charles & Sons, Building Commercial Building, Not Named House, Not Named 	302 299 279 279 278 275 274 273 272 271 270 312 369 284 232 280 281 236
21st Ave., 1019 21st Ave., 1109 21st Ave., 1118 21st Ave., 1209 21st Ave., 1210 21st Ave., 1210 21st Ave., 1210 21st Ave., 1418 21st Ave., 1420 21st Ave., 1420 21st Ave., 1424 21st Ave., 1426 21st Ave., 1430 21st Ave., 1434 21st Ave., 905 21st St., 301 - 305 22nd Ave., 1021 22nd Ave., 1104 22nd Ave., 1105 22nd Ave., 1120 22nd Ave., 1121	 House, Not Named Glascock-Bealle-Foster House House, Not Named House, Not Named Tuscaloosa High School House, Not Named Collier-Overby House Temerson, Charles & Sons, Building Commercial Building, Not Named House, Not Named 	302 299 279 279 275 274 275 274 273 272 271 270 312 369 284 232 280 281 236 282
21st Ave., 1019 21st Ave., 1109 21st Ave., 1118 21st Ave., 1209 21st Ave., 1210 21st Ave., 1210 21st Ave., 1210 21st Ave., 1418 21st Ave., 1420 21st Ave., 1420 21st Ave., 1420 21st Ave., 1420 21st Ave., 1424 21st Ave., 1426 21st Ave., 1430 21st Ave., 1434 21st Ave., 905 21st Ave., 905 21st St., 301 - 305 22nd Ave., 1021 22nd Ave., 1021 22nd Ave., 1104 22nd Ave., 1105 22nd Ave., 1113 22nd Ave., 1120 22nd Ave., 1121 22nd Ave., 1316	 House, Not Named Glascock-Bealle-Foster House House, Not Named House, Not Named Tuscaloosa High School House, Not Named Collier-Overby House Temerson, Charles & Sons, Building Commercial Building, Not Named House, Not Named 	302 299 279 279 278 275 274 273 272 271 270 312 369 284 232 280 281 236 282 284
21st Ave., 1019 21st Ave., 1109 21st Ave., 1118 21st Ave., 1209 21st Ave., 1210 21st Ave., 1210 21st Ave., 1210 21st Ave., 1418 21st Ave., 1420 21st Ave., 1420 21st Ave., 1424 21st Ave., 1426 21st Ave., 1430 21st Ave., 1434 21st Ave., 905 21st St., 301 - 305 22nd Ave., 1021 22nd Ave., 1104 22nd Ave., 1105 22nd Ave., 1120 22nd Ave., 1121	 House, Not Named Glascock-Bealle-Foster House House, Not Named House, Not Named Tuscaloosa High School House, Not Named Collier-Overby House Temerson, Charles & Sons, Building Commercial Building, Not Named House, Not Named 	302 299 279 279 278 275 274 273 272 271 270 312 369 284 232 280 281 236 282 284
21st Ave., 1019 21st Ave., 1109 21st Ave., 1118 21st Ave., 1209 21st Ave., 1210 21st Ave., 1210 21st Ave., 1210 21st Ave., 1418 21st Ave., 1420 21st Ave., 1424 21st Ave., 1426 21st Ave., 1430 21st Ave., 1434 21st Ave., 105 22nd Ave., 1105 22nd Ave., 1120 22nd Ave., 1121 22nd Ave., 1316 22nd Ave., 1320	 House, Not Named Glascock-Bealle-Foster House House, Not Named House, Not Named Tuscaloosa High School House, Not Named Collier-Overby House Temerson, Charles & Sons, Building Commercial Building, Not Named House, Not Named 	302 299 279 279 275 274 275 274 273 272 271 270 312 369 284 232 280 281 236 282 282 244 243
21st Ave., 1019 21st Ave., 1109 21st Ave., 1118 21st Ave., 1209 21st Ave., 1210 21st Ave., 1210 21st Ave., 1210 21st Ave., 1418 21st Ave., 1418 21st Ave., 1420 21st Ave., 1420 21st Ave., 1424 21st Ave., 1426 21st Ave., 1430 21st Ave., 1434 21st Ave., 905 21st Ave., 1021 22nd Ave., 1021 22nd Ave., 1104 22nd Ave., 1105 22nd Ave., 1113 22nd Ave., 1120 22nd Ave., 1121 22nd Ave., 1316 22nd Ave., 1320 22nd Ave., 1322	 House, Not Named Glascock-Bealle-Foster House House, Not Named House, Not Named Tuscaloosa High School House, Not Named Collier-Overby House Temerson, Charles & Sons, Building Commercial Building, Not Named House, Not Named 	302 299 279 279 278 275 274 273 272 271 270 312 369 284 232 280 281 236 282 282 244 243 242
21st Ave., 1019 21st Ave., 1109 21st Ave., 1118 21st Ave., 1209 21st Ave., 1210 21st Ave., 1418 21st Ave., 1420 21st Ave., 1420 21st Ave., 1424 21st Ave., 1426 21st Ave., 1430 21st Ave., 1434 21st Ave., 905 21st Ave., 905 21st St., 301 - 305 22nd Ave., 1021 22nd Ave., 1021 22nd Ave., 1104 22nd Ave., 1105 22nd Ave., 1105 22nd Ave., 1113 22nd Ave., 1120 22nd Ave., 1121 22nd Ave., 1316 22nd Ave., 1320 22nd Ave., 1322 22nd Ave., 1402	 House, Not Named Glascock-Bealle-Foster House House, Not Named House, Not Named Tuscaloosa High School House, Not Named Collier-Overby House Temerson, Charles & Sons, Building Commercial Building, Not Named House, Not Named 	302 299 279 279 275 274 275 274 273 272 271 270 312 369 284 232 280 281 281 236 282 244 243 242 264
21st Ave., 1019 21st Ave., 1109 21st Ave., 1118 21st Ave., 1209 21st Ave., 1210 21st Ave., 1210 21st Ave., 1210 21st Ave., 1418 21st Ave., 1418 21st Ave., 1420 21st Ave., 1420 21st Ave., 1424 21st Ave., 1426 21st Ave., 1430 21st Ave., 1434 21st Ave., 905 21st Ave., 1021 22nd Ave., 1021 22nd Ave., 1104 22nd Ave., 1105 22nd Ave., 1113 22nd Ave., 1120 22nd Ave., 1121 22nd Ave., 1316 22nd Ave., 1320 22nd Ave., 1322	 House, Not Named Glascock-Bealle-Foster House House, Not Named House, Not Named Tuscaloosa High School House, Not Named Collier-Overby House Temerson, Charles & Sons, Building Commercial Building, Not Named House, Not Named 	302 299 279 279 275 274 275 274 273 272 271 270 312 369 284 232 280 281 281 236 282 244 243 242 264
21st Ave., 1019 21st Ave., 1109 21st Ave., 1118 21st Ave., 1209 21st Ave., 1210 21st Ave., 1418 21st Ave., 1420 21st Ave., 1420 21st Ave., 1424 21st Ave., 1426 21st Ave., 1430 21st Ave., 1434 21st Ave., 905 21st Ave., 905 21st St., 301 - 305 22nd Ave., 1021 22nd Ave., 1021 22nd Ave., 1104 22nd Ave., 1105 22nd Ave., 1105 22nd Ave., 1113 22nd Ave., 1120 22nd Ave., 1121 22nd Ave., 1316 22nd Ave., 1320 22nd Ave., 1322 22nd Ave., 1402 22nd Ave., 1406	 House, Not Named Glascock-Bealle-Foster House House, Not Named House, Not Named Tuscaloosa High School House, Not Named Collier-Overby House Temerson, Charles & Sons, Building Commercial Building, Not Named House, Not Named 	302 299 279 279 275 274 275 274 273 272 271 270 312 369 284 232 280 281 281 236 282 244 243 242 264 263
21st Ave., 1019 21st Ave., 1109 21st Ave., 1118 21st Ave., 1209 21st Ave., 1210 21st Ave., 1418 21st Ave., 1420 21st Ave., 1420 21st Ave., 1424 21st Ave., 1426 21st Ave., 1430 21st Ave., 1434 21st Ave., 905 21st Ave., 905 21st St., 301 - 305 22nd Ave., 1021 22nd Ave., 1021 22nd Ave., 1104 22nd Ave., 1105 22nd Ave., 1105 22nd Ave., 1105 22nd Ave., 1120 22nd Ave., 1121 22nd Ave., 1316 22nd Ave., 1320 22nd Ave., 1322 22nd Ave., 1402 22nd Ave., 1406 22nd Ave., 1425	 House, Not Named Glascock-Bealle-Foster House House, Not Named House, Not Named Tuscaloosa High School House, Not Named Collier-Overby House Temerson, Charles & Sons, Building Commercial Building, Not Named House, Not Named 	302 299 279 279 275 274 275 274 273 272 271 270 312 369 284 232 280 281 236 282 244 243 242 264 263 267
21st Ave., 1019 21st Ave., 1109 21st Ave., 1118 21st Ave., 1209 21st Ave., 1210 21st Ave., 1418 21st Ave., 1420 21st Ave., 1420 21st Ave., 1420 21st Ave., 1420 21st Ave., 1424 21st Ave., 1426 21st Ave., 1430 21st Ave., 1434 21st Ave., 1434 21st Ave., 905 21st Ave., 1021 22nd Ave., 1021 22nd Ave., 1021 22nd Ave., 1105 22nd Ave., 1105 22nd Ave., 1105 22nd Ave., 1120 22nd Ave., 1121 22nd Ave., 1320 22nd Ave., 1320 22nd Ave., 1322 22nd Ave., 1406 22nd Ave., 1425 22nd Ave., 1427	 House, Not Named Glascock-Bealle-Foster House House, Not Named House, Not Named Tuscaloosa High School House, Not Named Collier-Overby House Temerson, Charles & Sons, Building Commercial Building, Not Named House, Not Named 	302 299 279 278 275 274 273 272 271 270 312 369 284 232 280 281 280 281 282 281 282 284 283 282 264 263 267 268
21st Ave., 1019 21st Ave., 1109 21st Ave., 1118 21st Ave., 1209 21st Ave., 1210 21st Ave., 1418 21st Ave., 1420 21st Ave., 1420 21st Ave., 1424 21st Ave., 1426 21st Ave., 1430 21st Ave., 1434 21st Ave., 905 21st Ave., 905 21st St., 301 - 305 22nd Ave., 1021 22nd Ave., 1021 22nd Ave., 1104 22nd Ave., 1105 22nd Ave., 1105 22nd Ave., 1105 22nd Ave., 1120 22nd Ave., 1121 22nd Ave., 1316 22nd Ave., 1320 22nd Ave., 1322 22nd Ave., 1402 22nd Ave., 1406 22nd Ave., 1425	 House, Not Named Glascock-Bealle-Foster House House, Not Named House, Not Named Tuscaloosa High School House, Not Named Collier-Overby House Temerson, Charles & Sons, Building Commercial Building, Not Named House, Not Named 	302 299 279 278 275 274 273 272 271 270 312 369 284 232 280 281 280 281 282 281 282 284 283 282 264 263 267 268
21st Ave., 1019 21st Ave., 1109 21st Ave., 1118 21st Ave., 1209 21st Ave., 1210 21st Ave., 1418 21st Ave., 1420 21st Ave., 1420 21st Ave., 1424 21st Ave., 1426 21st Ave., 1430 21st Ave., 1434 21st Ave., 905 21st St., 301 - 305 22nd Ave., 1021 22nd Ave., 1021 22nd Ave., 1021 22nd Ave., 1105 22nd Ave., 1105 22nd Ave., 1105 22nd Ave., 1120 22nd Ave., 1121 22nd Ave., 1320 22nd Ave., 1320 22nd Ave., 1322 22nd Ave., 1406 22nd Ave., 1425 22nd Ave., 1425 22nd Ave., 1427 22nd Ave., 1430	 House, Not Named Glascock-Bealle-Foster House House, Not Named House, Not Named Tuscaloosa High School House, Not Named Collier-Overby House Temerson, Charles & Sons, Building Commercial Building, Not Named House, Not Named 	302 299 279 279 275 274 273 272 271 270 312 369 284 232 280 281 280 281 281 236 282 244 243 244 243 264 263 267 268 262
21st Ave., 1019 21st Ave., 1109 21st Ave., 1118 21st Ave., 1209 21st Ave., 1210 21st Ave., 1418 21st Ave., 1420 21st Ave., 1420 21st Ave., 1424 21st Ave., 1426 21st Ave., 1430 21st Ave., 1434 21st Ave., 905 21st Ave., 905 21st St., 301 - 305 22nd Ave., 1021 22nd Ave., 1021 22nd Ave., 1104 22nd Ave., 1105 22nd Ave., 1105 22nd Ave., 1105 22nd Ave., 1120 22nd Ave., 1121 22nd Ave., 1320 22nd Ave., 1320 22nd Ave., 1320 22nd Ave., 1406 22nd Ave., 1406 22nd Ave., 1425 22nd Ave., 1427 22nd Ave., 1430 22nd Ave., 1431	 House, Not Named Glascock-Bealle-Foster House House, Not Named House, Not Named Tuscaloosa High School House, Not Named Collier-Overby House Temerson, Charles & Sons, Building Commercial Building, Not Named House, Not Named 	302 299 279 279 275 274 275 274 273 272 271 270 312 369 284 232 280 281 280 281 282 284 283 282 264 263 263 262 269
21st Ave., 1019 21st Ave., 1109 21st Ave., 1118 21st Ave., 1209 21st Ave., 1210 21st Ave., 1418 21st Ave., 1420 21st Ave., 1420 21st Ave., 1424 21st Ave., 1426 21st Ave., 1430 21st Ave., 1434 21st Ave., 105 22nd Ave., 1021 22nd Ave., 1021 22nd Ave., 1104 22nd Ave., 1105 22nd Ave., 1105 22nd Ave., 1120 22nd Ave., 1121 22nd Ave., 1121 22nd Ave., 1320 22nd Ave., 1320 22nd Ave., 1402 22nd Ave., 1402 22nd Ave., 1406 22nd Ave., 1425 22nd Ave., 1427 22nd Ave., 1430 22nd Ave., 1431 22nd Ave., 1431	 House, Not Named Glascock-Bealle-Foster House House, Not Named House, Not Named Tuscaloosa High School House, Not Named Collier-Overby House Temerson, Charles & Sons, Building Commercial Building, Not Named House, Not Named 	302 299 279 279 275 274 275 274 273 272 271 270 312 369 284 232 280 281 280 281 282 284 283 282 264 263 263 263 263 269 261
21st Ave., 1019 21st Ave., 1109 21st Ave., 1118 21st Ave., 1209 21st Ave., 1210 21st Ave., 1418 21st Ave., 1420 21st Ave., 1420 21st Ave., 1424 21st Ave., 1426 21st Ave., 1430 21st Ave., 1434 21st Ave., 905 21st Ave., 905 21st St., 301 - 305 22nd Ave., 1021 22nd Ave., 1021 22nd Ave., 1104 22nd Ave., 1105 22nd Ave., 1105 22nd Ave., 1105 22nd Ave., 1120 22nd Ave., 1121 22nd Ave., 1320 22nd Ave., 1320 22nd Ave., 1320 22nd Ave., 1406 22nd Ave., 1406 22nd Ave., 1425 22nd Ave., 1427 22nd Ave., 1430 22nd Ave., 1431	 House, Not Named Glascock-Bealle-Foster House House, Not Named House, Not Named Tuscaloosa High School House, Not Named Collier-Overby House Temerson, Charles & Sons, Building Commercial Building, Not Named House, Not Named 	302 299 279 279 275 274 275 274 273 272 271 270 312 369 284 232 280 281 280 281 282 284 283 282 264 263 263 263 263 269 261
21st Ave., 1019 21st Ave., 1109 21st Ave., 1118 21st Ave., 1209 21st Ave., 1210 21st Ave., 1418 21st Ave., 1420 21st Ave., 1420 21st Ave., 1424 21st Ave., 1426 21st Ave., 1430 21st Ave., 1434 21st Ave., 105 22nd Ave., 1021 22nd Ave., 1021 22nd Ave., 1105 22nd Ave., 1105 22nd Ave., 1105 22nd Ave., 1120 22nd Ave., 1121 22nd Ave., 1121 22nd Ave., 1320 22nd Ave., 1320 22nd Ave., 1402 22nd Ave., 1402 22nd Ave., 1406 22nd Ave., 1425 22nd Ave., 1427 22nd Ave., 1431 22nd Ave., 1431 22nd Ave., 1438 22nd Ave., 1440	 House, Not Named Glascock-Bealle-Foster House House, Not Named House, Not Named Tuscaloosa High School House, Not Named Collier-Overby House Temerson, Charles & Sons, Building Commercial Building, Not Named House, Not Named 	302 299 279 279 275 274 275 274 273 272 271 270 312 369 284 280 281 280 281 280 281 282 284 282 284 283 282 264 263 263 265 269 261 260
21st Ave., 1019 21st Ave., 1109 21st Ave., 1118 21st Ave., 1209 21st Ave., 1210 21st Ave., 1418 21st Ave., 1420 21st Ave., 1420 21st Ave., 1424 21st Ave., 1426 21st Ave., 1430 21st Ave., 1434 21st Ave., 105 22nd Ave., 1021 22nd Ave., 1021 22nd Ave., 1104 22nd Ave., 1105 22nd Ave., 1105 22nd Ave., 1120 22nd Ave., 1121 22nd Ave., 1121 22nd Ave., 1320 22nd Ave., 1320 22nd Ave., 1402 22nd Ave., 1406 22nd Ave., 1425 22nd Ave., 1425 22nd Ave., 1431 22nd Ave., 1431 22nd Ave., 1431 22nd Ave., 1438 22nd Ave., 1440 22nd Ave., 1442	 House, Not Named Glascock-Bealle-Foster House House, Not Named House, Not Named Tuscaloosa High School House, Not Named Collier-Overby House Temerson, Charles & Sons, Building Commercial Building, Not Named House, Not Named 	302 299 279 279 275 274 275 274 273 272 271 270 312 369 284 280 281 280 281 280 281 282 284 283 282 284 283 282 264 263 263 265 269 260 259
21st Ave., 1019 21st Ave., 1109 21st Ave., 1118 21st Ave., 1209 21st Ave., 1210 21st Ave., 1418 21st Ave., 1420 21st Ave., 1420 21st Ave., 1424 21st Ave., 1426 21st Ave., 1430 21st Ave., 1434 21st Ave., 105 22nd Ave., 1021 22nd Ave., 1021 22nd Ave., 1105 22nd Ave., 1105 22nd Ave., 1105 22nd Ave., 1120 22nd Ave., 1121 22nd Ave., 1121 22nd Ave., 1320 22nd Ave., 1320 22nd Ave., 1402 22nd Ave., 1402 22nd Ave., 1406 22nd Ave., 1425 22nd Ave., 1427 22nd Ave., 1431 22nd Ave., 1431 22nd Ave., 1438 22nd Ave., 1440	 House, Not Named Glascock-Bealle-Foster House House, Not Named House, Not Named Tuscaloosa High School House, Not Named Collier-Overby House Temerson, Charles & Sons, Building Commercial Building, Not Named House, Not Named 	302 299 279 279 275 274 275 274 273 272 271 270 312 369 284 280 281 280 281 280 281 282 284 283 282 284 283 282 264 263 263 265 269 260 259

22nd Ave., 1448	House Not Named	257
22nd Ave., 1446		
22nd Ave., 1452	Commorcial Ruilding, Not Namod	200
23rd Ave., 1204		
23rd Ave., 1204		
23rd Ave., 1210		
23rd Ave., 1300 23rd Ave., 1401		
23rd Ave., 1405		
23rd Ave., 1407		
23rd Ave., 1408		
23rd Ave., 1410		
23rd Ave., 1412		
23rd Ave., 1427	,	
23rd Ave., 1429		
27th Ave., 406		
27th Ave., 411		
27th Ave., 415		
27th Ave., 416		
27th Ave., 818		
27th St., 1104		
27th St., 1106		
27th St., 1118		
27th St., 1120		
27th St., 1207		
27th St., 1209		
27th St., 1211		
28th Ave. 714		
28th Ave., 810		
30th Ave., 419		
30th Ave., 602		
30th Ave., 608		
31st Ave., 708		
31st Ave., 709		
Crescent City Ave., 2220		
Greensboro Ave., 1010		
Greensboro Ave., 1218		
Greensboro Ave., 1305		
Greensboro Ave., 1308		
Greensboro Ave., 1416		
Greensboro Ave., 731		
Greensboro Ave., 800		
Greensboro Ave., 815		
Greensboro Ave., 900		
Gulf, Mobile & Ohio RR at Black Warrior River		
Jack Warner Pkwy., 1901		
Lurleen B Wallace Blvd. N, 1008		
Lurleen B Wallace Blvd. N, 1107		
Lurleen B Wallace Blvd. N, 815		
Lurleen B. Wallace Blvd. S, 1110		
Lurleen B. Wallace Blvd. S, 513		
Martin Luther King Jr., 509		
Martin Luther King Jr. Blvd		
Paul Bryant Dr., 2211		
Paul Bryant Dr., 2219		
Paul W. Bryant Dr., 2010		
Paul W. Bryant Dr., 2011		
Paul W. Bryant Dr., 2301		
Paul W. Bryant Dr., 2315		
Paul W. Bryant Dr., 2405		
Paul W. Bryant Dr., 2501		
Paul W. Bryant Dr., 2505		
Paul W. Bryant Dr., 2512		
Paul W. Bryant Dr., 2516		
Paul W. Bryant Dr., 2615		
Paul W. Bryant Dr., 2617		
Paul W. Bryant Dr., 2621		
Queen City Ave., 1110	. 110035, 1101 INAITIEU	293

Queen City Ave., 1200. House, Not Named. 290 Queen City Ave., 1208. House, Not Named. 280 Queen City Ave., 1208. House, Not Named. 288 Queen City Ave., 1202. House, Not Named. 288 Queen City Ave., 1302. House, Not Named. 358 Queen City Ave., 302. House, Not Named. 358 Queen City Ave., 804. House, Not Named. 325 Queen City Ave., 818. House, Not Named. 325 Queen City Ave., 818. House, Not Named. 325 Queen City Ave., 819. House, Not Named. 325 Queen City Ave., 820. House, Not Named. 388 Stillman, Bivd., 2312. House, Not Named. 98 Stillman, Bivd., 2500. Commercial Building, Not Named. 184 Stillman, Bivd., 2621. First African Baptist Church. 99 Stillman, Bivd., 2624. House, Not Named. 97 Stillman, Bivd., 2626. House, Not Named. 97 Stillman, Bivd., 2626. House, Not Named. 97 Stillman, Bivd., 2626. House, Not Na	Que en Oite Aug. 1000	Lieure Niet Niemend	004
Queen City Ave., 1208. House, Not Named. 288 Queen City Ave., 1414. House, Not Named. 288 Queen City Ave., 302. House, Not Named. 359 Queen City Ave., 306. House, Not Named. 358 Queen City Ave., 804. House, Not Named. 326 Queen City Ave., 804. House, Not Named. 325 Queen City Ave., 804. House, Not Named. 324 Stillman, Bivd., 2308. House, Not Named. 384 Stillman, Bivd., 2312. House, Not Named. 89 Stillman, Bivd., 2312. House, Not Named. 89 Stillman, Bivd., 2312. House, Not Named. 89 Stillman, Bivd., 2520. Bus Station 184 Stillman, Bivd., 2621. First African Baptist Church. 99 Stillman, Bivd., 2624. House, Not Named. 67 Stillman, Bivd., 2810. State Highway Department Division Office. 94 Stillman, Bivd., 2814. State Highway Department Division Office. 94 Stillman, Bivd., 2814. State Highway Department Division Office. 94 Sti			
Queen City Ave, 1220. House, Not Named. 288 Queen City Ave, 1220. House, Not Named. 276 Queen City Ave, 306. House, Not Named. 359 Queen City Ave, 306. House, Not Named. 326 Queen City Ave, 804. House, Not Named. 326 Queen City Ave, 818. House, Not Named. 324 Stillman, Blvd, 2308. House, Not Named. 324 Stillman, Blvd, 2312. House, Not Named. 88 Stillman, Blvd, 2320. House, Not Named. 89 Stillman, Blvd, 2500. Commercial Building, Not Named. 183 Stillman, Blvd, 2615. Odd Fellows Hall. 98 Stillman, Blvd, 2626. House, Not Named. 97 Stillman, Blvd, 2626. House, Not Named. 97 Stillman, Blvd, 2626. House, Not Named. 97 Stillman, Blvd, 2814. State Highway Department Division Office. 94 Stillman, Blvd, 3102. House, Not Named. 97 Stillman, Blvd, SW cor. 27th Ave. Greenwood Cemetery. 100 T Y Rogers Jr. Ave., 1301 - 1309			
Queen City Ave, 1414. House, Not Named. 276 Queen City Ave, 302. House, Not Named. 359 Queen City Ave, 804. House, Not Named. 326 Queen City Ave, 804. House, Not Named. 325 Queen City Ave, 804. House, Not Named. 322 Queen City Ave, 818. House, Not Named. 324 Stillman, Bivd, 2308. House, Not Named. 384 Stillman, Bivd, 2312. House, Not Named. 89 Stillman, Bivd, 2500. Commercial Building, Not Named. 90 Stillman, Bivd, 2615. Odd Fellows Hall. 98 Stillman, Bivd, 2626. House, Not Named. 97 Stillman, Bivd, 2806. House, Not Named. 91 Stillman, Bivd, 2906. House, Not Named. 91 Stillman, Bivd, 2924. House, Not Named. 91 Stillman, Bivd, 3102. Commercial Building, Not Named. 125 T Y Rogers Jr. Ave. Greenwood Cemetery 100 T Y Rogers Jr. Ave. Commercial Building, Not Named. 124 T Y Rogers Jr. Ave. Commercial Building,			
Queen City Ave., 302 House, Not Named. 359 Queen City Ave., 306. House, Not Named. 358 Queen City Ave., 818. House, Not Named. 326 Queen City Ave., 820. House, Not Named. 324 Stillman, Blvd, 2308. House, Not Named. 88 Stillman, Blvd, 2312. House, Not Named. 89 Stillman, Blvd, 2320. House, Not Named. 89 Stillman, Blvd, 2500. Commercial Building, Not Named. 90 Stillman Blvd, 2615. Odd Fellows Hall 98 Stillman Blvd, 2626. House, Not Named. 97 Stillman Blvd, 2626. House, Not Named. 97 Stillman Blvd, 2626. House, Not Named. 97 Stillman, Blvd, 2620. House, Not Named. 91 Stillman, Blvd, 2006. House, Not Named. 134 Stillman, Blvd, 2012. House, Not Named. 134 Stillman, Blvd, 3102. House, Not Named. 134 Stillman, Blvd, 301. 310. 1309 Commercial Building, Not Named. 125 T Y Rogers Jr. Ave., 130. <td></td> <td></td> <td></td>			
Queen City Ave., 306. House, Not Named. 358 Queen City Ave., 804. House, Not Named. 326 Queen City Ave., 818. House, Not Named. 325 Gueen City Ave., 820. House, Not Named. 324 Stillman, Bivd., 2308. House, Not Named. 88 Stillman, Bivd., 2312. House, Not Named. 89 Stillman, Bivd., 2500. Commercial Building, Not Named. 90 Stillman, Bivd., 2520. Bus Station 183 Stillman, Bivd., 2621. First African Baptist Church. 99 Stillman, Bivd., 2626. House, Not Named. 97 Stillman, Bivd., 2626. House, Not Named. 97 Stillman, Bivd., 2824. House, Not Named. 91 Stillman, Bivd., 2824. House, Not Named. 91 Stillman, Bivd., 2824. House, Not Named. 91 Stillman, Bivd., 2824. House, Not Named. 134 Stillman, Bivd., 2824. House, Not Named. 134 Stillman, Bivd., 2824. House, Not Named. 134 Stillman, Bivd., 2814. Stote Higingwize Papa			
Queen City Ave., 804 House, Not Named 326 Queen City Ave., 818 House, Not Named 325 Queen City Ave., 820 House, Not Named 324 Stillman, Blvd., 2308 House, Not Named 88 Stillman, Blvd., 2320 House, Not Named 89 Stillman, Blvd., 2500 Commercial Building, Not Named 184 Stillman, Blvd., 2615 Odd Fellows Hall 98 Stillman, Blvd., 2620 Bus Station 183 Stillman, Blvd., 2626 House, Not Named 97 Stillman, Blvd., 2006 House, Not Named 91 Stillman, Blvd., 2024 House, Not Named 134 Stillman, Blvd., 2020 Commercial Building, Not Named 125 T Y Rogers Jr. Ave., 1208 Commercial Building, Not Named 124 T Y Rogers Jr. Ave., 1714 House, Not Named 361 T Y Rogers Jr. Ave., 800 Blk. E side Commercial Bui			
Queen City Ave., 818. House, Not Named. 325 Queen City Ave., 820. House, Not Named. 324 Stillman, Blvd., 2308 House, Not Named. 89 Stillman, Blvd., 2312 House, Not Named. 89 Stillman, Blvd., 2500 Commercial Building, Not Named. 183 Stillman, Blvd., 2615 Odd Fellows Hall 98 Stillman, Blvd., 2621 First African Baptist Church. 99 Stillman, Blvd., 2824 House, Not Named. 97 Stillman, Blvd., 2814 State Highway Department Division Office. 94 Stillman, Blvd., 2814 State Highway Department Division Office. 94 Stillman, Blvd., 3102 House, Not Named. 134 Stillman, Blvd., SW cor. 27th Ave. Greenwood Cemetery. 100 T Y Rogers Jr. Ave., 1208. Commercial Building, Not Named. 125 T Y Rogers Jr. Ave., 1301 - 1309 Commercial Building, Not Named. 124 T Y Rogers Jr. Ave., 800 Bik. E side. Commercial Building, Not Named. 93 T Y Rogers Jr. Ave., 804 Guid-Verner House. 346 University Blvd., 1904 G			
Queen Citý Ave., 820. House, Not Named. 324 Stillman, Blvd., 2308. House, Not Named. 88 Stillman, Blvd., 2312. House, Not Named. 89 Stillman, Blvd., 2320. House, Not Named. 90 Stillman, Blvd., 2520. Bus Station 183 Stillman Blvd., 2520. Bus Station 183 Stillman Blvd., 2615. Odd Fellows Hall 98 Stillman Blvd., 2826. House, Not Named 97 Stillman Blvd., 2814. State Highway Department Division Office. 94 Stillman, Blvd., 2924. House, Not Named 91 Stillman, Blvd., 2924. House, Not Named 91 Stillman, Blvd., 2924. House, Not Named 91 Stillman, Blvd., SW cor. 27th Ave. Greenwood Cemetery 100 T Y Rogers Jr. Ave., 1301 - 1309. Commercial Building, Not Named 124 T Y Rogers Jr. Ave., 800 Blk. E side. Commercial Building, Not Named 66 T Y Rogers Jr. Ave., 800 Blk. E side. Commercial Building, Not Named 332 T Y Rogers Jr. Ave., 814 House, Not Named 346			
Stillman, Bivd., 2308 House, Not Named 88 Stillman, Bivd., 2312 House, Not Named 89 Stillman, Bivd., 2500 Commercial Building, Not Named 184 Stillman, Bivd., 2520 Bus Station 183 Stillman, Bivd., 2621 First African Baptist Church 99 Stillman Bivd., 2626 House, Not Named 97 Stillman Bivd., 2626 House, Not Named 97 Stillman Bivd., 2814 State Highway Department Division Office 94 Stillman, Bivd., 2906 House, Not Named 87 Stillman, Bivd., 3102 House, Not Named 134 Stillman, Bivd., 3102 House, Not Named 125 T Y Rogers Jr. Ave, 1301 - 1309 Commercial Building, Not Named 124 T Y Rogers Jr. Ave, 710. House, Not Named 67 T Y Rogers Jr. Ave, 710. House, Not Named 93 T Y Rogers Jr. Ave, 800 Blk. E side. Commercial Building, Not Named 94 University Blvd., 1904 Guild-Verner House. 346 University Blvd., 2016 Commercial Building, Not Named 370			
Stillman, Blvd., 2312 House, Not Named 89 Stillman, Blvd., 2320 House, Not Named 90 Stillman, Blvd., 2500 Commercial Building, Not Named 184 Stillman, Blvd., 2615 Odd Fellows Hall 98 Stillman, Blvd., 2626 House, Not Named 97 Stillman, Blvd., 2626 House, Not Named 97 Stillman, Blvd., 2826 House, Not Named 97 Stillman, Blvd., 2906 House, Not Named 97 Stillman, Blvd., 2906 House, Not Named 91 Stillman, Blvd., 2906 House, Not Named 91 Stillman, Blvd., 3102 House, Not Named 134 Stillman, Blvd., 3102 House, Not Named 125 T Y Rogers Jr. Ave., 1301 - 1309 Commercial Building, Not Named 124 T Y Rogers Jr. Ave., 1301 - 1309 Commercial Building, Not Named 66 T Y Rogers Jr. Ave., 800 Blk. E side Commercial Building, Not Named 93 T Y Rogers Jr. Ave., 804 Guild-Verner House. 346 University Blvd., 1904 Guild-Verner House. 346 University Blvd., 1914 Broad Stree Apartments 352			
Stillman, Blvd., 2320House, Not Named.90Stillman, Blvd., 2500Commercial Building, Not Named184Stillman, Blvd., 2615Odd Fellows Hall98Stillman, Blvd., 2621First African Baptist Church99Stillman Blvd., 2626House, Not Named97Stillman Blvd., 2814State Highway Department Division Office94Stillman, Blvd., 2906House, Not Named87Stillman, Blvd., 2906House, Not Named91Stillman, Blvd., 2924House, Not Named91Stillman, Blvd., 3102House, Not Named134Stillman, Blvd., SW cor. 27th Ave.Greenwood Cemetry100T Y Rogers Jr. Ave., 1301 - 1309Commercial Building, Not Named124Y Rogers Jr. Ave., 1301 - 1309Commercial Building, Not Named66T Y Rogers Jr. Ave., 710.House, Not Named67T Y Rogers Jr. Ave., 800 Bik. E sideCommercial Building, Not Named92University Blvd., 1904Guild-Verner House, Not Named92University Blvd., 1920House, Not Named372University Blvd., 2008House, Not Named372University Blvd., 2501Commercial Building, Not Named174University Blvd., 2501Commercial Building, Not Named172University Blvd., 251Commercial Building, Not Named172University Blvd., 251Commercial Building, Not Named172University Blvd., 2524Commercial Building, Not Named172University Blvd., 251Commercial Building, Not Named<			
Stillman, Bivd., 2500Commercial Building, Not Named184Stillman, Bivd., 2615Odd Fellows Hall98Stillman, Bivd., 2621First African Baptist Church.99Stillman Bivd., 2626House, Not Named97Stillman, Bivd., 2814State Highway Department Division Office94Stillman, Bivd., 2906House, Not Named87Stillman, Bivd., 2906House, Not Named91Stillman, Bivd., 2906House, Not Named91Stillman, Bivd., 2924House, Not Named91Stillman, Bivd., 3102House, Not Named134Stillman, Bivd., SW cor. 27th Ave.Greenwood Cemetery100T Y Rogers Jr. Ave., 1031 - 1309Commercial Building, Not Named124T Y Rogers Jr. Ave., 1714House, Not Named66T Y Rogers Jr. Ave., 800 Bik. E sideCommercial Building, Not Named93T Y Rogers Jr. Ave., 814House, Not Named92University Blvd., 1920House, Not Named352University Blvd., 1920House, Not Named372University Blvd., 2008House, Not Named372University Blvd., 2501Commercial Building, Not Named372University Blvd., 2511Commercial Building, Not Named171University Blvd., 2514 - 2518Commercial Building, Not Named172University Blvd., 2514 - 2518Commercial Building, Not Named174University Blvd., 2609House, Not Named174University Blvd., 2616House, Not Named174University B	Stillman, Blvd., 2312	. House, Not Named	89
Stillman Bivd, 2520 Bus Station 183 Stillman Bivd, 2615 Odd Fellows Hall 98 Stillman Bivd, 2620 First African Baptist Church 99 Stillman Bivd, 2620 House, Not Named 97 Stillman Bivd, 2620 House, Not Named 97 Stillman Bivd, 2906 House, Not Named 87 Stillman, Bivd, 2924 House, Not Named 91 Stillman, Bivd, 3102 House, Not Named 134 Stillman, Bivd, SW cor. 27th Ave. Greenwood Cemetery 100 T Y Rogers Jr. Ave., 1208 Commercial Building, Not Named 124 T Y Rogers Jr. Ave., 1714 House, Not Named 66 T Y Rogers Jr. Ave., 800 Bik. E side Commercial Building, Not Named 92 University Bivd, 1904 Guild-Verner House 346 University Bivd, 1904 Guild-Verner House 346 University Bivd, 2501 Commercial Building, Not Named 372 University Bivd, 2501 Commercial Building, Not Named 170 University Bivd, 2511 Commercial Building, Not Named 172 University Bivd, 2514 251 Commercial Building, Not Named <t< td=""><td></td><td></td><td></td></t<>			
Stillman Bivd., 2615Odd Fellows Hall98Stillman, Bivd., 2621First African Baptist Church.99Stillman Bivd., 2814State Highway Department Division Office.94Stillman, Bivd., 2906House, Not Named.87Stillman, Bivd., 2924House, Not Named.134Stillman, Bivd., 2924House, Not Named.134Stillman, Bivd., SW cor. 27th Ave.Greenwood Cemetery100T Y Rogers Jr. Ave., 1208Commercial Building, Not Named.125T Y Rogers Jr. Ave., 1301 - 1309Commercial Building, Not Named.124T Y Rogers Jr. Ave., 1714House, Not Named.66T Y Rogers Jr. Ave., 800 Blk. E sideCommercial Building, Not Named.93T Y Rogers Jr. Ave., 800 Blk. E sideCommercial Building, Not Named.93T Y Rogers Jr. Ave., 814House, Not Named.92University Blvd., 1914Broad Stree Apartments352University Blvd., 1920House, Not Named.372University Blvd., 2106Commercial Building, Not Named.372University Blvd., 2509Commercial Building, Not Named.172University Blvd., 2511Commercial Building, Not Named.172University Blvd., 2515Robertson Transfer Co.173University Blvd., 2623ES29Commercial Building, Not Named.174University Blvd., 2614House, Not Named.174University Blvd., 2615Robertson Transfer Co.173University Blvd., 2615Robertson Transfer Co.174University Bl	Stillman, Blvd., 2500	. Commercial Building, Not Named	184
Stillman, Blvd., 2621First African Baptist Church99Stillman Blvd., 2626House, Not Named97Stillman, Blvd., 2906House, Not Named87Stillman, Blvd., 2906House, Not Named87Stillman, Blvd., 2924House, Not Named91Stillman, Blvd., 3102House, Not Named134Stillman, Blvd., SW cor. 27th Ave.Greenwood Cemetery100T Y Rogers Jr. Ave., 1208Commercial Building, Not Named125T Y Rogers Jr. Ave., 1301 - 1309Commercial Building, Not Named124T Y Rogers Jr. Ave., 710House, Not Named66T Y Rogers Jr. Ave., 800 Blk E sideCommercial Building, Not Named93T Y Rogers Jr. Ave., 814House, Not Named92University Blvd., 1904Guild-Verner House346University Blvd., 1914Broad Stree Apartments352University Blvd., 2008House, Not Named370University Blvd., 2106Commercial Building, Not Named372University Blvd., 2501Commercial Building, Not Named171University Blvd., 2511Commercial Building, Not Named172University Blvd., 2521Commercial Building, Not Named174University Blvd., 2523Commercial Building, Not Named174University Blvd., 2608House, Not Named174University Blvd., 2515Robertson Transfer Co.173University Blvd., 2614House, Not Named14University Blvd., 2614House, Not Named14University Blvd.,	Stillman, Blvd., 2520	. Bus Station	183
Stillman Blvd., 2626 House, Not Named 97 Stillman Blvd., 2814 State Highway Department Division Office 94 Stillman, Blvd., 2906 House, Not Named 87 Stillman, Blvd., 2924 House, Not Named 91 Stillman, Blvd., 2924 House, Not Named 134 Stillman, Blvd., SW cor. 27th Ave. Greenwood Cemetery 100 T Y Rogers Jr. Ave., 1208 Commercial Building, Not Named 125 T Y Rogers Jr. Ave., 1301 - 1309 Commercial Building, Not Named 124 T Y Rogers Jr. Ave., 710 House, Not Named 66 T Y Rogers Jr. Ave., 800 Blk. E side Commercial Building, Not Named 93 T Y Rogers Jr. Ave., 800 Blk. E side Commercial Building, Not Named 92 University Blvd., 1904 Guild-Verner House 346 University Blvd., 1914 Broad Stree Apartments 352 University Blvd., 2106 Commercial Building, Not Named 372 University Blvd., 2501 Commercial Building, Not Named 170 University Blvd., 2511 Commercial Building, Not Named 171 University Blvd., 2515 Robertson Transfer Co. 173	Stillman Blvd., 2615	. Odd Fellows Hall	98
Stillman Blvd., 2626 House, Not Named 97 Stillman Blvd., 2814 State Highway Department Division Office 94 Stillman, Blvd., 2906 House, Not Named 87 Stillman, Blvd., 2924 House, Not Named 91 Stillman, Blvd., 2924 House, Not Named 134 Stillman, Blvd., SW cor. 27th Ave. Greenwood Cemetery 100 T Y Rogers Jr. Ave., 1208 Commercial Building, Not Named 125 T Y Rogers Jr. Ave., 1301 - 1309 Commercial Building, Not Named 124 T Y Rogers Jr. Ave., 710 House, Not Named 66 T Y Rogers Jr. Ave., 800 Blk. E side Commercial Building, Not Named 93 T Y Rogers Jr. Ave., 800 Blk. E side Commercial Building, Not Named 92 University Blvd., 1904 Guild-Verner House 346 University Blvd., 1914 Broad Stree Apartments 352 University Blvd., 2106 Commercial Building, Not Named 372 University Blvd., 2501 Commercial Building, Not Named 170 University Blvd., 2511 Commercial Building, Not Named 171 University Blvd., 2515 Robertson Transfer Co. 173			
Stillman Blvd., 2814State Highway Department Division Office.94Stillman, Blvd., 2906House, Not Named87Stillman, Blvd., 3102House, Not Named91Stillman, Blvd., 3102House, Not Named134Stillman, Blvd., SW cor. 27th Ave.Greenwood Cemetery100T Y Rogers Jr. Ave., 1208Commercial Building, Not Named125T Y Rogers Jr. Ave., 1301 - 1309Commercial Building, Not Named124T Y Rogers Jr. Ave., 1714House, Not Named66T Y Rogers Jr. Ave., 800 Blk. E sideCommercial Building, Not Named93T Y Rogers Jr. Ave., 814House, Not Named92University Blvd., 1904Guild-Verner House.346University Blvd., 1920House, Not Named372University Blvd., 2008House, Not Named370University Blvd., 2016Commercial Building, Not Named372University Blvd., 2106Commercial Building, Not Named372University Blvd., 2501Commercial Building, Not Named170University Blvd., 2514Commercial Building, Not Named172University Blvd., 2515Robertson Transfer Co.173University Blvd., 2521Commercial Building, Not Named174University Blvd., 2620House, Not Named14University Blvd., 2613House, Not Named174University Blvd., 2614House, Not Named134University Blvd., 2614House, Not Named134University Blvd., 2614House, Not Named14Uni			
Stillman, Blvd., 2906House, Not Named87Stillman, Blvd., 2924House, Not Named91Stillman, Blvd., 2024House, Not Named134Stillman, Blvd., SW cor. 27th Ave.Greenwood Cemetery100T Y Rogers Jr. Ave., 1208Commercial Building, Not Named125T Y Rogers Jr. Ave., 1301 - 1309Commercial Building, Not Named126T Y Rogers Jr. Ave., 1714House, Not Named66T Y Rogers Jr. Ave., 710House, Not Named67T Y Rogers Jr. Ave., 800 Blk. E sideCommercial Building, Not Named93T Y Rogers Jr. Ave., 814House, Not Named92University Blvd., 1904Guild-Verner House346University Blvd., 1914Broad Stree Apartments352University Blvd., 1920House, Not Named370University Blvd., 2008House, Not Named372University Blvd., 2016Commercial Building, Not Named372University Blvd., 2501Commercial Building, Not Named171University Blvd., 2514Commercial Building, Not Named172University Blvd., 2514Commercial Building, Not Named174University Blvd., 2514Commercial Building, Not Named174University Blvd., 2608House, Not Named174University Blvd., 2613House, Not Named174University Blvd., 2613House, Not Named174University Blvd., 2614House, Not Named174University Blvd., 2618House, Not Named111University Blvd., 2618<	Stillman Blvd., 2814	State Highway Department Division Office	94
Stillman, Blvd., 2924House, Not Named91Stillman, Blvd., SW cor. 27th Ave.Greenwood Cemetery100T Y Rogers Jr. Ave., 1208Commercial Building, Not Named125T Y Rogers Jr. Ave., 1301 - 1309Commercial Building, Not Named124T Y Rogers Jr. Ave., 1714House, Not Named66T Y Rogers Jr. Ave., 710House, Not Named67T Y Rogers Jr. Ave., 710House, Not Named93T Y Rogers Jr. Ave., 814House, Not Named92University Blvd., 1904Guild-Verner House346University Blvd., 1914Broad Stree Apartments352University Blvd., 1920House, Not Named370University Blvd., 2106Commercial Building, Not Named372University Blvd., 2501Commercial Building, Not Named171University Blvd., 2511Commercial Building, Not Named172University Blvd., 25142518Commercial Building, Not Named381University Blvd., 25142518Commercial Building, Not Named172University Blvd., 2523Commercial Building, Not Named174University Blvd., 2514Commercial Building, Not Named174University Blvd., 2608House, Not Named174University Blvd., 2613House, Not Named174University Blvd., 2614House, Not Named175University Blvd., 2613House, Not Named14University Blvd., 2618House, Not Named14University Blvd., 2618House, Not Named14 <tr< td=""><td></td><td></td><td></td></tr<>			
Stillman, Blvd., 3102House, Not Named134Stillman, Blvd., SW cor. 27th Ave.Greenwood Cemetery100T Y Rogers Jr. Ave., 1208Commercial Building, Not Named125T Y Rogers Jr. Ave., 1301 - 1309Commercial Building, Not Named124T Y Rogers Jr. Ave., 1714House, Not Named66T Y Rogers Jr. Ave., 800 Blk. E sideCommercial Building, Not Named93T Y Rogers Jr. Ave., 800 Blk. E sideCommercial Building, Not Named92University Blvd., 1904Guild-Verner House346University Blvd., 1914Broad Stree Apartments352University Blvd., 2008House, Not Named370University Blvd., 2008House, Not Named171University Blvd., 2501Commercial Building, Not Named172University Blvd., 2509Commercial Building, Not Named171University Blvd., 2511Commercial Building, Not Named172University Blvd., 25142518Commercial Building, Not Named172University Blvd., 2514Commercial Building, Not Named174University Blvd., 2523-2529Commercial Building, Not Named174University Blvd., 2613House, Not Named124University Blvd., 2613House, Not Named13University Blvd., 2613House, Not Named13University Blvd., 2618House, Not Named14University Blvd., 2618House, Not Named14University Blvd., 2618House, Not Named14University Blvd., 2620House, Not Na			
Stillman, Blvd., SW cor. 27th Ave.Greenwood Cemetery100T Y Rogers Jr. Ave., 1208Commercial Building, Not Named125T Y Rogers Jr. Ave., 1301 - 1309Commercial Building, Not Named124T Y Rogers Jr. Ave., 1714House, Not Named66T Y Rogers Jr. Ave., 710House, Not Named67T Y Rogers Jr. Ave., 800 Blk. E sideCommercial Building, Not Named93T Y Rogers Jr. Ave., 814House, Not Named92University Blvd., 1904Guild-Verner House346University Blvd., 1914Broad Stree Apartments352University Blvd., 1920House, Not Named370University Blvd., 2008House, Not Named372University Blvd., 2501Commercial Building, Not Named170University Blvd., 2501Commercial Building, Not Named171University Blvd., 2514 - 2518Commercial Building, Not Named381University Blvd., 2515Robertson Transfer Co.173University Blvd., 2523-2529Commercial Building, Not Named174University Blvd., 2608House, Not Named12University Blvd., 2613House, Not Named14University Blvd., 2614House, Not Named11University Blvd., 2618House, Not Named14University Blvd., 2613House, Not Named13University Blvd., 2614House, Not Named14University Blvd., 2618House, Not Named14University Blvd., 2618House, Not Named14University Blvd., 2616			
T Y Rogers Jr. Ave., 1208.Commercial Building, Not Named125T Y Rogers Jr. Ave., 1301 - 1309Commercial Building, Not Named124T Y Rogers Jr. Ave., 1714.House, Not Named66T Y Rogers Jr. Ave., 710.House, Not Named67T Y Rogers Jr. Ave., 800 Blk. E sideCommercial Building, Not Named93T Y Rogers Jr. Ave., 814.House, Not Named92University Blvd., 1904Guild-Verner House346University Blvd., 1914Broad Stree Apartments352University Blvd., 2008House, Not Named370University Blvd., 2008House, Not Named370University Blvd., 2501Commercial Building, Not Named372University Blvd., 2509Commercial Building, Not Named170University Blvd., 2514Commercial Building, Not Named172University Blvd., 2515Robertson Transfer Co.173University Blvd., 2515Commercial Building, Not Named174University Blvd., 2523-2529Commercial Building, Not Named174University Blvd., 2613House, Not Named122University Blvd., 2613House, Not Named133University Blvd., 2613House, Not Named144University Blvd., 2614House, Not Named144University Blvd., 2618House, Not Named144University Blvd., 2613House, Not Named144University Blvd., 2614House, Not Named144University Blvd., 2618House, Not Named144University Blvd.,			
T Y Rogers Jr. Ave., 1301 - 1309Commercial Building, Not Named124T Y Rogers Jr. Ave., 1714House, Not Named66T Y Rogers Jr. Ave., 710House, Not Named67T Y Rogers Jr. Ave., 800 Blk. E sideCommercial Building, Not Named93T Y Rogers Jr. Ave., 814House, Not Named92University Blvd., 1904Guild-Verner House346University Blvd., 1914Broad Stree Apartments352University Blvd., 2008House, Not Named345University Blvd., 2008House, Not Named370University Blvd., 2008Commercial Building, Not Named372University Blvd., 2501Commercial Building, Not Named170University Blvd., 2509Commercial Building, Not Named171University Blvd., 2511Commercial Building, Not Named172University Blvd., 2514 - 2518Commercial Building, Not Named174University Blvd., 2523-2529Commercial Building, Not Named174University Blvd., 2608House, Not Named122University Blvd., 2609House, Not Named122University Blvd., 2613House, Not Named131University Blvd., 2614House, Not Named114University Blvd., 2616House, Not Named114University Blvd., 2618House, Not Named114University Blvd., 2614House, Not Named101University Blvd., 2616House, Not Named116University Blvd., 2616House, Not Named15University Blvd., 2626 </td <td></td> <td></td> <td></td>			
T Y Rogers Jr. Ave., 1714			
T Y Rogers Jr. Ave., 710House, Not Named67T Y Rogers Jr. Ave., 800 Blk. E sideCommercial Building, Not Named93T Y Rogers Jr. Ave., 814House, Not Named92University Blvd., 1904Guild-Verner House346University Blvd., 1914Broad Stree Apartments352University Blvd., 1920House, Not Named345University Blvd., 2008House, Not Named370University Blvd., 2501Commercial Building, Not Named372University Blvd., 2509Commercial Building, Not Named170University Blvd., 2511Commercial Building, Not Named171University Blvd., 25142515Robertson Transfer Co.173University Blvd., 2523-2529Commercial Building, Not Named174University Blvd., 2609House, Not Named133University Blvd., 2614House, Not Named13University Blvd., 2613House, Not Named14University Blvd., 2614House, Not Named11University Blvd., 2614House, Not Named11University Blvd., 2614House, Not Named11University Blvd., 2613House, Not Named11University Blvd., 2614House, Not Named10 <td></td> <td></td> <td></td>			
T Y Rogers Jr. Ave., 800 Blk. E side			
T Y Rogers Jr. Ave., 814			
University Blvd., 1904Guild-Verner House.346University Blvd., 1914Broad Stree Apartments352University Blvd., 1920House, Not Named345University Blvd., 2008House, Not Named370University Blvd., 2106Commercial Building, Not Named372University Blvd., 2501Commercial Building, Not Named170University Blvd., 2509Commercial Building, Not Named171University Blvd., 2511Commercial Building, Not Named172University Blvd., 2514 - 2518Commercial Building, Not Named381University Blvd., 2514 - 2518Commercial Building, Not Named174University Blvd., 2523Commercial Building, Not Named174University Blvd., 2523Commercial Building, Not Named174University Blvd., 2608House, Not Named12University Blvd., 2608House, Not Named13University Blvd., 2613House, Not Named14University Blvd., 2614House, Not Named11University Blvd., 2618House, Not Named10University Blvd., 2620House, Not Named8University Blvd., 2625House, Not Named7University Blvd., 2626House, Not Named15University Blvd., 2626House, Not Named15University Blvd., 2626House, Not Named6University Blvd., 2720House, Not Named15			
University Blvd., 1914Broad Stree Apartments352University Blvd., 1920House, Not Named345University Blvd., 2008House, Not Named370University Blvd., 2106Commercial Building, Not Named372University Blvd., 2501Commercial Building, Not Named170University Blvd., 2509Commercial Building, Not Named171University Blvd., 2511Commercial Building, Not Named172University Blvd., 2514 - 2518Commercial Building, Not Named381University Blvd., 2515Robertson Transfer Co.173University Blvd., 2521Commercial Building, Not Named174University Blvd., 2523-2529Commercial Building, Not Named174University Blvd., 2608House, Not Named12University Blvd., 2613House, Not Named13University Blvd., 2614House, Not Named14University Blvd., 2614House, Not Named10University Blvd., 2616House, Not Named10University Blvd., 2620House, Not Named8University Blvd., 2625House, Not Named7University Blvd., 2626House, Not Named15University Blvd., 2626House, Not Named15University Blvd., 2626House, Not Named6University Blvd., 2720House, Not Named1			
University Blvd., 1920House, Not Named345University Blvd., 2008House, Not Named370University Blvd., 2106Commercial Building, Not Named372University Blvd., 2501Commercial Building, Not Named170University Blvd., 2509Commercial Building, Not Named171University Blvd., 2511Commercial Building, Not Named172University Blvd., 2514 - 2518Commercial Building, Not Named381University Blvd., 2515Robertson Transfer Co.173University Blvd., 2521Commercial Building, Not Named174University Blvd., 2523-2529Commercial Building, Not Named175University Blvd., 2608House, Not Named122University Blvd., 2613House, Not Named13University Blvd., 2614House, Not Named14University Blvd., 2614House, Not Named10University Blvd., 2616House, Not Named10University Blvd., 2620House, Not Named8University Blvd., 2625House, Not Named7University Blvd., 2625House, Not Named15University Blvd., 2626House, Not Named15University Blvd., 2626House, Not Named15University Blvd., 2626House, Not Named15University Blvd., 2720House, Not Named1			
University Blvd., 2008House, Not Named370University Blvd., 2106Commercial Building, Not Named372University Blvd., 2501Commercial Building, Not Named170University Blvd., 2509Commercial Building, Not Named171University Blvd., 2511Commercial Building, Not Named172University Blvd., 2514 - 2518Commercial Building, Not Named381University Blvd., 2515Robertson Transfer Co.173University Blvd., 2521Commercial Building, Not Named174University Blvd., 2523-2529Commercial Building, Not Named175University Blvd., 2608House, Not Named12University Blvd., 2609House, Not Named13University Blvd., 2613House, Not Named14University Blvd., 2616House, Not Named10University Blvd., 2620House, Not Named9University Blvd., 2620House, Not Named7University Blvd., 2625House, Not Named7University Blvd., 2626House, Not Named15University Blvd., 2626House, Not Named15University Blvd., 2720House, Not Named1	University Blvd., 1914	. Broad Stree Apartments	352
UniversityBlvd., 2106372UniversityBlvd., 2501Commercial Building, Not Named170UniversityBlvd., 2509Commercial Building, Not Named171UniversityBlvd., 2511Commercial Building, Not Named172UniversityBlvd., 2514 - 2518Commercial Building, Not Named381UniversityBlvd., 2515Robertson Transfer Co.173UniversityBlvd., 2521Commercial Building, Not Named174UniversityBlvd., 2523-2529Commercial Building, Not Named175UniversityBlvd., 2608House, Not Named12UniversityBlvd., 2613House, Not Named13UniversityBlvd., 2613House, Not Named14UniversityBlvd., 2616House, Not Named10UniversityBlvd., 2618House, Not Named9UniversityBlvd., 2620House, Not Named15UniversityBlvd., 2626House, Not Named15UniversityBlvd., 2626House, Not Named15UniversityBlvd., 2626House, Not Named14			
University Blvd., 2501Commercial Building, Not Named170University Blvd., 2509Commercial Building, Not Named171University Blvd., 2511Commercial Building, Not Named172University Blvd., 2514 - 2518Commercial Building, Not Named381University Blvd., 2515Robertson Transfer Co.173University Blvd., 2521Commercial Building, Not Named174University Blvd., 2523-2529Commercial Building, Not Named175University Blvd., 2608House, Not Named12University Blvd., 2613House, Not Named13University Blvd., 2614House, Not Named14University Blvd., 2616House, Not Named10University Blvd., 2618House, Not Named10University Blvd., 2620House, Not Named10University Blvd., 2621Commercial Building, Not Named15University Blvd., 2625House, Not Named15University Blvd., 2626House, Not Named15University Blvd., 2626House, Not Named15University Blvd., 2720House, Not Named1			
University Blvd., 2509Commercial Building, Not Named171University Blvd., 2511Commercial Building, Not Named172University Blvd., 2514 - 2518Commercial Building, Not Named381University Blvd., 2515Robertson Transfer Co.173University Blvd., 2521Commercial Building, Not Named174University Blvd., 2523-2529Commercial Building, Not Named175University Blvd., 2608House, Not Named12University Blvd., 2613House, Not Named13University Blvd., 2613House, Not Named14University Blvd., 2614House, Not Named10University Blvd., 2616House, Not Named10University Blvd., 2620House, Not Named10University Blvd., 2621House, Not Named15University Blvd., 2625House, Not Named15University Blvd., 2626House, Not Named15University Blvd., 2626House, Not Named15University Blvd., 2720House, Not Named1			
University Blvd., 2511Commercial Building, Not Named172University Blvd., 2514 - 2518Commercial Building, Not Named381University Blvd., 2515Robertson Transfer Co.173University Blvd., 2521Commercial Building, Not Named174University Blvd., 2523-2529Commercial Building, Not Named175University Blvd., 2608House, Not Named12University Blvd., 2609House, Not Named13University Blvd., 2613House, Not Named14University Blvd., 2614House, Not Named10University Blvd., 2616House, Not Named10University Blvd., 2618House, Not Named10University Blvd., 2620House, Not Named10University Blvd., 2621House, Not Named15University Blvd., 2625House, Not Named15University Blvd., 2626House, Not Named15University Blvd., 2626House, Not Named15University Blvd., 2720House, Not Named1			
University Blvd., 2514 - 2518Commercial Building, Not Named381University Blvd., 2515Robertson Transfer Co.173University Blvd., 2521Commercial Building, Not Named174University Blvd., 2523-2529Commercial Building, Not Named175University Blvd., 2608House, Not Named12University Blvd., 2609House, Not Named13University Blvd., 2613House, Not Named14University Blvd., 2614House, Not Named11University Blvd., 2616House, Not Named10University Blvd., 2618House, Not Named9University Blvd., 2620House, Not Named8University Blvd., 2624Commercial Building, Not Named7University Blvd., 2625House, Not Named15University Blvd., 2626House, Not Named15University Blvd., 2626House, Not Named14			
University Blvd., 2515Robertson Transfer Co.173University Blvd., 2521Commercial Building, Not Named174University Blvd., 2523-2529Commercial Building, Not Named175University Blvd., 2608House, Not Named12University Blvd., 2609House, Not Named13University Blvd., 2613House, Not Named14University Blvd., 2614House, Not Named11University Blvd., 2616House, Not Named10University Blvd., 2618House, Not Named9University Blvd., 2620House, Not Named8University Blvd., 2624Commercial Building, Not Named7University Blvd., 2625House, Not Named15University Blvd., 2626House, Not Named6University Blvd., 2720House, Not Named1			
University Blvd., 2521Commercial Building, Not Named174University Blvd., 2523-2529Commercial Building, Not Named175University Blvd., 2608House, Not Named12University Blvd., 2609House, Not Named13University Blvd., 2613House, Not Named14University Blvd., 2614House, Not Named11University Blvd., 2616House, Not Named10University Blvd., 2618House, Not Named9University Blvd., 2620House, Not Named9University Blvd., 2624Commercial Building, Not Named7University Blvd., 2625House, Not Named15University Blvd., 2626House, Not Named6University Blvd., 2720House, Not Named1	University Blvd., 2514 - 2518	. Commercial Building, Not Named	381
University Blvd., 2523-2529Commercial Building, Not Named175University Blvd., 2608House, Not Named12University Blvd., 2609House, Not Named13University Blvd., 2613House, Not Named14University Blvd., 2614House, Not Named11University Blvd., 2616House, Not Named10University Blvd., 2618House, Not Named9University Blvd., 2620House, Not Named8University Blvd., 2624Commercial Building, Not Named7University Blvd., 2625House, Not Named15University Blvd., 2626House, Not Named6University Blvd., 2720House, Not Named1	University Blvd., 2515	. Robertson Transfer Co	173
University Blvd., 2523-2529Commercial Building, Not Named175University Blvd., 2608House, Not Named12University Blvd., 2609House, Not Named13University Blvd., 2613House, Not Named14University Blvd., 2614House, Not Named11University Blvd., 2616House, Not Named10University Blvd., 2618House, Not Named9University Blvd., 2620House, Not Named8University Blvd., 2624Commercial Building, Not Named7University Blvd., 2625House, Not Named15University Blvd., 2626House, Not Named6University Blvd., 2720House, Not Named1	University Blvd., 2521	. Commercial Building, Not Named	174
University Blvd., 260812University Blvd., 2609House, Not NamedUniversity Blvd., 261313University Blvd., 2614House, Not NamedUniversity Blvd., 261614University Blvd., 2618House, Not NamedUniversity Blvd., 2620House, Not NamedUniversity Blvd., 2624Commercial Building, Not NamedUniversity Blvd., 2625House, Not NamedUniversity Blvd., 2626House, Not NamedUniversity Blvd., 2627House, Not NamedUniversity Blvd., 2628House, Not NamedUniversity Blvd., 2626House, Not NamedUniversity Blvd., 2720House, Not Named1House, Not Named			
University Blvd., 260913University Blvd., 2613House, Not NamedUniversity Blvd., 261414University Blvd., 2616House, Not NamedUniversity Blvd., 261810University Blvd., 2620House, Not NamedUniversity Blvd., 2624Commercial Building, Not NamedUniversity Blvd., 2625House, Not NamedUniversity Blvd., 2626House, Not NamedUniversity Blvd., 2627House, Not NamedUniversity Blvd., 2628House, Not NamedUniversity Blvd., 2626House, Not NamedUniversity Blvd., 2626House, Not NamedUniversity Blvd., 2626House, Not NamedUniversity Blvd., 2626House, Not NamedUniversity Blvd., 2720House, Not Named1House, Not Named1House, Not Named			
University Blvd., 2613House, Not Named14University Blvd., 2614House, Not Named11University Blvd., 2616House, Not Named10University Blvd., 2618House, Not Named9University Blvd., 2620House, Not Named8University Blvd., 2624Commercial Building, Not Named7University Blvd., 2625House, Not Named15University Blvd., 2626House, Not Named6University Blvd., 2720House, Not Named1			
University Blvd., 261411University Blvd., 261610University Blvd., 261810University Blvd., 2620House, Not NamedUniversity Blvd., 26248University Blvd., 2625Commercial Building, Not NamedUniversity Blvd., 262615University Blvd., 26266University Blvd., 2720House, Not NamedUniversity Blvd., 27201			
University Blvd., 261610University Blvd., 2618House, Not NamedUniversity Blvd., 2620House, Not NamedUniversity Blvd., 2624Commercial Building, Not NamedUniversity Blvd., 2625House, Not NamedUniversity Blvd., 2626House, Not NamedUniversity Blvd., 2720House, Not Named			
University Blvd., 26189University Blvd., 2620House, Not NamedUniversity Blvd., 2624Commercial Building, Not NamedTuniversity Blvd., 2625House, Not NamedUniversity Blvd., 2626House, Not NamedUniversity Blvd., 2626House, Not NamedUniversity Blvd., 2626House, Not NamedUniversity Blvd., 27201			
University Blvd., 26208University Blvd., 2624Commercial Building, Not NamedUniversity Blvd., 2625House, Not NamedUniversity Blvd., 26266University Blvd., 2720House, Not Named			
University Blvd., 26247University Blvd., 262515University Blvd., 262615University Blvd., 26266University Blvd., 27201			
University Blvd., 2625			
University Blvd., 2626			
University Blvd., 2720 1			
University Bivd., 2800			
	University Bivo., 2800		22

APPENDIX C

Properties Surveyed (Downtown Area)

Addroop	Name	Sito #
Address	Name	Site #

	Commercial Building, Not Named		27
	Commercial Building, Not Named		28
	Commercial Building, Not Named		30
	Commercial Building, Not Named		10.1
	Commercial Building, Not Named		10.2
	Commercial Building, Not Named		10.3 11
	Commercial Building, Not Named Tuscaloosa News Bld		115
	Commercial Building, Not Named		115
	Commercial Building, Not Named		112
	Commercial Building, Not Named		40
	Commercial Building, Not Named		41
	Commercial Building, Not Named		44
	Commercial Building, Not Named		42
	Commercial Building, Not Named		45
	Commercial Building, Not Named		46
	Commercial Building, Not Named		119
	Alta Apartments		47
	Austin Motor Co		48
	Commercial Building, Not Named		49
	Commercial Building, Not Named		150
	Commercial Building, Not Named		50
	Commercial Building, Not Named		51
	Commercial Building, Not Named		54
	Commercial Building, Not Named		55
	Commercial Building, Not Named		56
	Commercial Building, Not Named		57
	Commercial Building, Not Named		58
	Alston Building		53
	Commercial Building, Not Named		78
	Commercial Building, Not Named		77
	Southern Bell Telephone Co		120
	Bell Telephone Switching Building		110
	Bell Telephone Garage		111
	Commercial Building, Not Named		118
07th St., 2118 - 2120	Commercial Building, Not Named	Downtown -	117
07th St., 2123	Commercial Building, Not Named	Downtown -	100
07th St., 2201	Criterion Laundry	Downtown -	121
07th St., 2207	Telephone Exchange	Downtown -	122
07th St., 2208 - 2210	Commercial Building, Not Named	Downtown -	129
07th St., 2209 - 2211	Lancaster Furniture	Downtown -	123
07th St., 2212	Commercial Building, Not Named	Downtown -	128
07th St., 2213 - 2215	Lancaster Furniture	Downtown -	124
07th St., 2214	Commercial Building, Not Named	Downtown -	127
	West Alabama Furniture Co		126
	Lancaster Furniture		125
	Commercial Building, Not Named		154
	Commercial Building, Not Named		113
	House, Not Named		159
	Commercial Building, Not Named		160
	House, Not Named		143
	House, Not Named		144
	Commercial Building, Not Named		134
	Commercial Building, Not Named		133
	Commercial Building, Not Named		132
	Commercial Building, Not Named		135
	Commercial Building, Not Named		136
	Commercial Building, Not Named		131
	Commercial Building, Not Named		138
08th St., 2223	Commercial Building, Not Named	Downtown -	139

	Malfanzia Da Andrew D. Office	Deventering	400
	. McKenzie, Dr. Andrew D., Office		130
	. Commercial Building, Not Named		106
	. Commercial Building, Not Named		141
09th St., 2119	. Commercial Building, Not Named	Downtown -	148
09th St., 2123	. Commercial Building, Not Named	Downtown -	104
	Stafford Plaza Condos/Bank of Tuscaloosa		149
	. Commercial Building, Not Named		82
	. Commercial Building, Not Named		161
	. Commercial Building, Not Named		38
	Commercial Building, Not Named		109
21st Ave., 800	. Commercial Building, Not Named	Downtown -	108
21st Ave., 805	House, Not Named	Downtown -	145
	Commercial Building, Not Named		107
	Tolbert-Strudwick-Ellis House		146
215t Ave., 011	Commercial Duilding, Net Nemed	Downtown -	
2 ISLAVE., 816	. Commercial Building, Not Named	Downtown -	142
	. House, Not Named		105
21st St., 819	Commercial Building, Not Named	Downtown -	147
22nd Ave., 520	City Hall Annex	Downtown -	52
	Commercial Building, Not Named		43
	. Dr. Pepper Bottling Co		151
			152
	Burchfield Building		
	. Foster Funeral Home		98
	Foster Funeral Home		99
22nd Ave., 716	Commercial Building, Not Named	Downtown -	97
22nd Ave., 730 - 732	Commercial Building, Not Named	Downtown -	96
	Commercial Building, Not Named		137
	Commercial Building, Not Named		101
	Commercial Building, Not Named		102
	Commercial Building, Not Named		103
23nd Ave., 612	Commercial Building, Not Named	Downtown -	85
23nd Ave., 612	Commercial Building, Not Named	Downtown -	84
	Diamond Theatre		89
	Commercial Building, Not Named		091
	First Baptist Church Annex		90
	Commercial Building, Not Named		092
	Oak City Service Station		093
23rd Ave., 811	Commercial Building, Not Named	Downtown -	94
23rd Ave., 900 block	Commercial Building, Not Named	Downtown -	95
	. Leland Hardware Co. Warehouse		86
	. Commercial Building, Not Named		87
	. Diamond Sundry Co.		
			88
Greensboro Ave., 301			
Groopshara Ava 400			12
	. Commercial Building, Not Named	Downtown -	153
		Downtown -	
Greensboro Ave., 500	. Commercial Building, Not Named	Downtown - Downtown -	153
Greensboro Ave., 500 Greensboro Ave., 504	. Commercial Building, Not Named . Commercial Building, Not Named . Commercial Building, Not Named	Downtown - Downtown - Downtown -	153 71 72
Greensboro Ave., 500 Greensboro Ave., 504 Greensboro Ave., 509	Commercial Building, Not Named	Downtown - Downtown - Downtown - Downtown -	153 71 72 150
Greensboro Ave., 500 Greensboro Ave., 504 Greensboro Ave., 509 Greensboro Ave., 511	Commercial Building, Not Named	Downtown - Downtown - Downtown - Downtown - Downtown -	153 71 72 150 70.1
Greensboro Ave., 500 Greensboro Ave., 504 Greensboro Ave., 509 Greensboro Ave., 511 Greensboro Ave., 512	Commercial Building, Not Named	Downtown - Downtown - Downtown - Downtown - Downtown - Downtown -	153 71 72 150 70.1 73
Greensboro Ave., 500 Greensboro Ave., 504 Greensboro Ave., 509 Greensboro Ave., 511 Greensboro Ave., 512 Greensboro Ave., 514	Commercial Building, Not Named	Downtown - Downtown - Downtown - Downtown - Downtown - Downtown - Downtown -	153 71 72 150 70.1 73 74
Greensboro Ave., 500 Greensboro Ave., 504 Greensboro Ave., 509 Greensboro Ave., 511 Greensboro Ave., 512 Greensboro Ave., 514 Greensboro Ave., 515	Commercial Building, Not Named	Downtown - Downtown - Downtown - Downtown - Downtown - Downtown - Downtown - Downtown -	153 71 72 150 70.1 73
Greensboro Ave., 500 Greensboro Ave., 504 Greensboro Ave., 509 Greensboro Ave., 511 Greensboro Ave., 512 Greensboro Ave., 514 Greensboro Ave., 515	Commercial Building, Not Named	Downtown - Downtown - Downtown - Downtown - Downtown - Downtown - Downtown - Downtown -	153 71 72 150 70.1 73 74
Greensboro Ave., 500 Greensboro Ave., 504 Greensboro Ave., 509 Greensboro Ave., 511 Greensboro Ave., 512 Greensboro Ave., 514 Greensboro Ave., 515 Greensboro Ave., 516	Commercial Building, Not Named	Downtown - Downtown - Downtown - Downtown - Downtown - Downtown - Downtown - Downtown - Downtown -	153 71 72 150 70.1 73 74 70.2 75
Greensboro Ave., 500 Greensboro Ave., 504 Greensboro Ave., 509 Greensboro Ave., 511 Greensboro Ave., 512 Greensboro Ave., 514 Greensboro Ave., 515 Greensboro Ave., 515 Greensboro Ave., 516 Greensboro Ave., 519	Commercial Building, Not Named	Downtown - Downtown - Downtown - Downtown - Downtown - Downtown - Downtown - Downtown - Downtown - Downtown -	153 71 72 150 70.1 73 74 70.2 75 69
Greensboro Ave., 500 Greensboro Ave., 504 Greensboro Ave., 509 Greensboro Ave., 511 Greensboro Ave., 512 Greensboro Ave., 514 Greensboro Ave., 515 Greensboro Ave., 516 Greensboro Ave., 519 Greensboro Ave., 521	Commercial Building, Not Named	Downtown - Downtown -	153 71 72 150 70.1 73 74 70.2 75 69 68
Greensboro Ave., 500 Greensboro Ave., 504 Greensboro Ave., 509 Greensboro Ave., 511 Greensboro Ave., 512 Greensboro Ave., 514 Greensboro Ave., 515 Greensboro Ave., 516 Greensboro Ave., 519 Greensboro Ave., 521 Greensboro Ave., 521	Commercial Building, Not Named	Downtown - Downtown -	153 71 72 150 70.1 73 74 70.2 75 69 68 60
Greensboro Ave., 500 Greensboro Ave., 504 Greensboro Ave., 509 Greensboro Ave., 511 Greensboro Ave., 512 Greensboro Ave., 514 Greensboro Ave., 515 Greensboro Ave., 516 Greensboro Ave., 519 Greensboro Ave., 521 Greensboro Ave., 525 Greensboro Ave., 525 Greensboro Ave., 525	Commercial Building, Not Named	Downtown - Downtown -	153 71 72 150 70.1 73 74 70.2 75 69 68 60 59
Greensboro Ave., 500 Greensboro Ave., 504 Greensboro Ave., 509 Greensboro Ave., 511 Greensboro Ave., 512 Greensboro Ave., 514 Greensboro Ave., 515 Greensboro Ave., 516 Greensboro Ave., 519 Greensboro Ave., 521 Greensboro Ave., 525 Greensboro Ave., 525 Greensboro Ave., 525 rear Greensboro Ave., 550	Commercial Building, Not Named	Downtown - Downtown -	153 71 72 150 70.1 73 74 70.2 75 69 68 60
Greensboro Ave., 500 Greensboro Ave., 504 Greensboro Ave., 509 Greensboro Ave., 511 Greensboro Ave., 512 Greensboro Ave., 514 Greensboro Ave., 515 Greensboro Ave., 516 Greensboro Ave., 519 Greensboro Ave., 521 Greensboro Ave., 525 Greensboro Ave., 525 Greensboro Ave., 525 rear Greensboro Ave., 550	Commercial Building, Not Named	Downtown - Downtown -	153 71 72 150 70.1 73 74 70.2 75 69 68 60 59
Greensboro Ave., 500 Greensboro Ave., 504 Greensboro Ave., 509 Greensboro Ave., 511 Greensboro Ave., 512 Greensboro Ave., 514 Greensboro Ave., 515 Greensboro Ave., 516 Greensboro Ave., 519 Greensboro Ave., 521 Greensboro Ave., 525 Greensboro Ave., 525 Greensboro Ave., 525 Greensboro Ave., 550 Greensboro Ave., 600	Commercial Building, Not Named	Downtown - Downtown -	153 71 72 150 70.1 73 74 70.2 75 69 68 60 59 76
Greensboro Ave., 500 Greensboro Ave., 504 Greensboro Ave., 509 Greensboro Ave., 511 Greensboro Ave., 512 Greensboro Ave., 514 Greensboro Ave., 515 Greensboro Ave., 516 Greensboro Ave., 521 Greensboro Ave., 521 Greensboro Ave., 525 Greensboro Ave., 525 rear Greensboro Ave., 525 rear Greensboro Ave., 550 Greensboro Ave., 600 Greensboro Ave., 600	Commercial Building, Not Named	Downtown - Downtown -	153 71 72 150 70.1 73 74 70.2 75 69 68 60 59 68 60 59 76 67 61
Greensboro Ave., 500 Greensboro Ave., 504 Greensboro Ave., 509 Greensboro Ave., 511 Greensboro Ave., 512 Greensboro Ave., 514 Greensboro Ave., 515 Greensboro Ave., 516 Greensboro Ave., 521 Greensboro Ave., 521 Greensboro Ave., 525 Greensboro Ave., 525 rear Greensboro Ave., 525 rear Greensboro Ave., 550 Greensboro Ave., 600 Greensboro Ave., 600 Greensboro Ave., 609	Commercial Building, Not Named	Downtown - Downtown -	153 71 72 150 70.1 73 74 70.2 75 69 68 60 59 68 60 59 76 67 61 62
Greensboro Ave., 500 Greensboro Ave., 504 Greensboro Ave., 509 Greensboro Ave., 511 Greensboro Ave., 512 Greensboro Ave., 514 Greensboro Ave., 515 Greensboro Ave., 516 Greensboro Ave., 519 Greensboro Ave., 521 Greensboro Ave., 525 Greensboro Ave., 525 rear Greensboro Ave., 525 rear Greensboro Ave., 550 Greensboro Ave., 600 Greensboro Ave., 600 Greensboro Ave., 609 Greensboro Ave., 611-617	Commercial Building, Not Named	Downtown - Downtown -	153 71 72 150 70.1 73 74 70.2 75 69 68 60 59 68 60 59 76 67 61 62 63
Greensboro Ave., 500 Greensboro Ave., 504 Greensboro Ave., 509 Greensboro Ave., 511 Greensboro Ave., 512 Greensboro Ave., 514 Greensboro Ave., 515 Greensboro Ave., 516 Greensboro Ave., 519 Greensboro Ave., 521 Greensboro Ave., 525 Greensboro Ave., 525 rear Greensboro Ave., 525 rear Greensboro Ave., 600 Greensboro Ave., 600 Greensboro Ave., 609 Greensboro Ave., 609 Greensboro Ave., 611-617 Greensboro Ave., 612	Commercial Building, Not Named	Downtown - Downtown -	153 71 72 150 70.1 73 74 70.2 75 69 68 60 59 68 60 59 76 67 61 62 63 66
Greensboro Ave., 500 Greensboro Ave., 504 Greensboro Ave., 509 Greensboro Ave., 511 Greensboro Ave., 512 Greensboro Ave., 514 Greensboro Ave., 515 Greensboro Ave., 516 Greensboro Ave., 519 Greensboro Ave., 521 Greensboro Ave., 525 Greensboro Ave., 525 rear Greensboro Ave., 525 rear Greensboro Ave., 600 Greensboro Ave., 600 Greensboro Ave., 609 Greensboro Ave., 609 Greensboro Ave., 611-617 Greensboro Ave., 612 Greensboro Ave., 619-621	Commercial Building, Not Named	Downtown - Downtown -	153 71 72 150 70.1 73 74 70.2 75 69 68 60 59 68 60 59 76 67 61 62 63 66 64
Greensboro Ave., 500 Greensboro Ave., 504 Greensboro Ave., 509 Greensboro Ave., 511 Greensboro Ave., 512 Greensboro Ave., 514 Greensboro Ave., 515 Greensboro Ave., 516 Greensboro Ave., 521 Greensboro Ave., 521 Greensboro Ave., 525 Greensboro Ave., 525 rear Greensboro Ave., 525 rear Greensboro Ave., 600 Greensboro Ave., 600 Greensboro Ave., 600 Greensboro Ave., 601 Greensboro Ave., 601 Greensboro Ave., 611-617 Greensboro Ave., 612 Greensboro Ave., 619-621 Greensboro Ave., 620	Commercial Building, Not Named Commercial	Downtown - Downtown -	153 71 72 150 70.1 73 74 70.2 75 69 68 60 59 68 60 59 76 67 61 62 63 66
Greensboro Ave., 500 Greensboro Ave., 504 Greensboro Ave., 509 Greensboro Ave., 511 Greensboro Ave., 512 Greensboro Ave., 514 Greensboro Ave., 515 Greensboro Ave., 516 Greensboro Ave., 521 Greensboro Ave., 521 Greensboro Ave., 525 Greensboro Ave., 525 rear Greensboro Ave., 525 rear Greensboro Ave., 600 Greensboro Ave., 600 Greensboro Ave., 600 Greensboro Ave., 601 Greensboro Ave., 601 Greensboro Ave., 611-617 Greensboro Ave., 612 Greensboro Ave., 619-621 Greensboro Ave., 620	Commercial Building, Not Named	Downtown - Downtown -	153 71 72 150 70.1 73 74 70.2 75 69 68 60 59 68 60 59 76 67 61 62 63 66 64
Greensboro Ave., 500 Greensboro Ave., 504 Greensboro Ave., 509 Greensboro Ave., 511 Greensboro Ave., 512 Greensboro Ave., 514 Greensboro Ave., 515 Greensboro Ave., 516 Greensboro Ave., 519 Greensboro Ave., 521 Greensboro Ave., 525 Greensboro Ave., 525 rear Greensboro Ave., 525 rear Greensboro Ave., 600 Greensboro Ave., 600 Greensboro Ave., 609 Greensboro Ave., 609 Greensboro Ave., 611-617 Greensboro Ave., 612 Greensboro Ave., 612 Greensboro Ave., 620 Greensboro Ave., 621	Commercial Building, Not Named Commercial	Downtown - Downtown -	$\begin{array}{c} 153\\ 71\\ 72\\ 150\\ 70.1\\ 73\\ 74\\ 70.2\\ 75\\ 69\\ 68\\ 60\\ 59\\ 66\\ 67\\ 61\\ 62\\ 63\\ 66\\ 64\\ 65\\ \end{array}$
Greensboro Ave., 500 Greensboro Ave., 504 Greensboro Ave., 509 Greensboro Ave., 511 Greensboro Ave., 512 Greensboro Ave., 514 Greensboro Ave., 515 Greensboro Ave., 516 Greensboro Ave., 521 Greensboro Ave., 521 Greensboro Ave., 525 Greensboro Ave., 525 rear Greensboro Ave., 525 rear Greensboro Ave., 600 Greensboro Ave., 600 Greensboro Ave., 609 Greensboro Ave., 609 Greensboro Ave., 611-617 Greensboro Ave., 612 Greensboro Ave., 612 Greensboro Ave., 620 Greensboro Ave., 621 Greensboro Ave., 919 - 925	Commercial Building, Not Named Commercial	Downtown - Downtown -	153 71 72 150 70.1 73 74 70.2 75 69 68 60 59 76 61 62 63 66 64 65 81 83
Greensboro Ave., 500 Greensboro Ave., 504 Greensboro Ave., 509 Greensboro Ave., 511 Greensboro Ave., 512 Greensboro Ave., 514 Greensboro Ave., 515 Greensboro Ave., 516 Greensboro Ave., 519 Greensboro Ave., 521 Greensboro Ave., 525 Greensboro Ave., 525 rear Greensboro Ave., 525 rear Greensboro Ave., 600 Greensboro Ave., 600 Greensboro Ave., 609 Greensboro Ave., 609 Greensboro Ave., 611-617 Greensboro Ave., 612 Greensboro Ave., 612 Greensboro Ave., 620 Greensboro Ave., 621 Greensboro Ave., 919 - 925 Lurleen B. Wallace Blvd. N., 605	Commercial Building, Not Named Commercial	Downtown - Downtown -	153 71 72 150 70.1 73 74 70.2 75 69 68 60 59 76 61 62 63 66 64 65 81

Tuscaloosa, Alabama • Greater Downtown Study • Historic Resource Survey Report

Stillman Blvd 2222	Commercial Building, Not Named	Downtown	140
	Greyhound Bus Terminal		39
	Commercial Building, Not Named		114
	Commercial Building, Not Named		38
	Exchange Building		37
	Commercial Building, Not Named		36
	Commercial Building, Not Named		26
	U.S. Post Office / City Hall		35
	Commercial Building, Not Named		25
	Commercial Building, Not Named		23
	Grant, W. T., Store		24 34
University Divd., 2215	Commercial Building, Not Named	Downtown -	23
	Commercial Building, Not Named		23 33
	Commercial Building, Not Named		22
	Commercial Building, Not Named		29
	Commercial Building, Not Named		21
	Commercial Building, Not Named		32
	Kress Building		31
	Commercial Building, Not Named		20
	Commercial Building, Not Named		18
	Commercial Building, Not Named		9
	Commercial Building, Not Named		8
	Commercial Building, Not Named		156
	Commercial Building, Not Named		7
	Commercial Building, Not Named		6
	Commercial Building, Not Named		5
	Commercial Building, Not Named		17
	Commercial Building, Not Named		4
	Commercial Building, Not Named		16
	Commercial Building, Not Named		3
	Commercial Building, Not Named		2
University Blvd., 2319	Commercial Building, Not Named	Downtown -	15
University Blvd., 2320	Commercial Building, Not Named	Downtown -	19
University Blvd., 2321	Commercial Building, Not Named	Downtown -	14
	Commercial Building, Not Named		13
University Blvd., 2330	First National Bank	Downtown -	1
University Blvd., 2427	Commercial Building, Not Named	Downtown -	79
	First National Bank		157
•			

APPENDIX D

Properties Included in Downtown NR District and/or PELA Survey That Have Been Demolished

Address	Name	Site #
06th St., 2000 Commercial B		
06th St., 2123 Commercial B		
06th St., 2123 Commercial B		
06th St., 2301 Commercial B	uilding, Not Named	Gone -
06th St., 2305-2307 Commercial Bi		
06th St., 2309-2311 Commercial Bi		
06th St., 2315 Commercial B		
06th St., 2317 Commercial Bi	uilding, Not Named	Gone -
06th St., 2319-2323 Commercial Bi	uilding, Not Named	Gone -
07th St., 2223 - 2225 Commercial Bi		
07th St., 2231 Commercial B	uilding, Not Named	Gone
07th St., 2317-23198 Commercial B	uilding, Not Named	Gone -
07th St., 2516 Commercial Bi	uilding, Not Named	Gone -
21st Ave., 617 Commercial B	uilding, Not Named	Gone
22nd Ave., 718 - 726 Commercial B	uilding, Not Named	Gone
23nd Ave., 525-531 Commercial B	uilding, Not Named	Gone -
23nd Ave., 612 Commercial B	uilding, Not Named	Gone -
23rd Ave., 705 Van Hoose Bu		
University Blvd., 2009 Commercial B	uilding, Not Named	Gone -



SCHNEIDER Historic Preservation, LLC 411 East 6th Street, Anniston AL 36207 • Phone: (256) 310-6320 Fax: (334) 323-5631 • e-mail: dbschneider@bellsouth.net

www.shphistoric.com